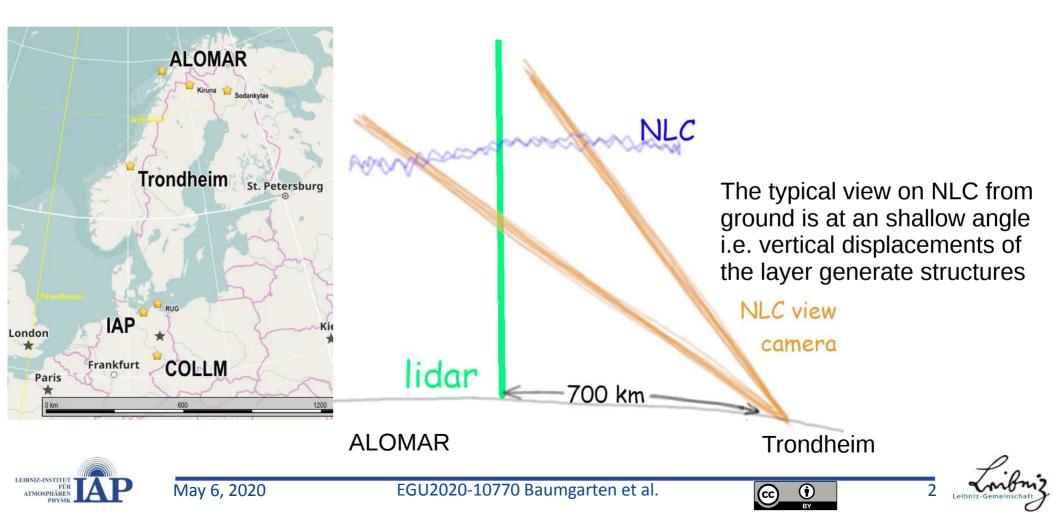
Revealing small scale dynamics at the altitude of noctilucent clouds (NLC)

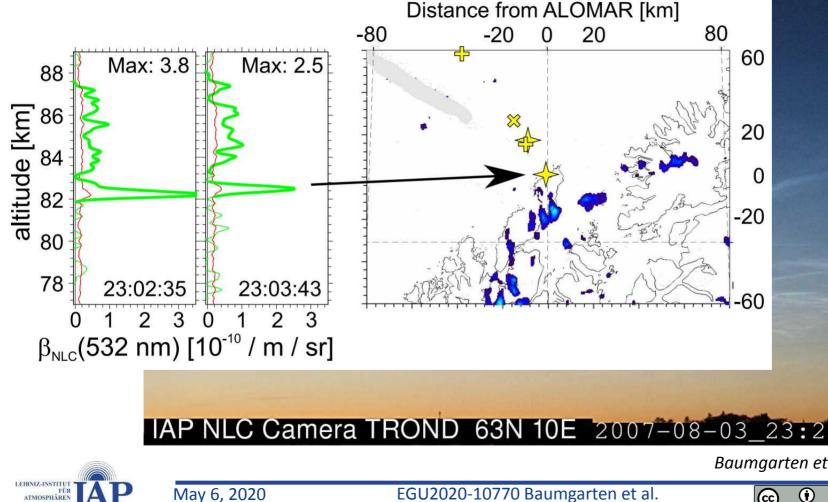
G. Baumgarten¹, Jorge L. Chau¹, Jens Fiedler¹, Michael Gerding¹, Franz-Josef Lübken¹, Britta Schäfer^{1,2}

¹Leibniz-Institute of Atmospheric Physics, Kühlungsborn, Germany ²University of Oslo, Oslo, Norway

Simultaneous lidar and camera observations



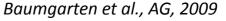
First simultaneous lidar and camera observations (2007)



NLC display during a rocket campaign. Used as launch decision for the **ECOMA** rocket

> Super support by Patrick Espy

IAP NLC Camera TROND 63N 10E 2007-08-03_23:23:07 Sol: -09.2



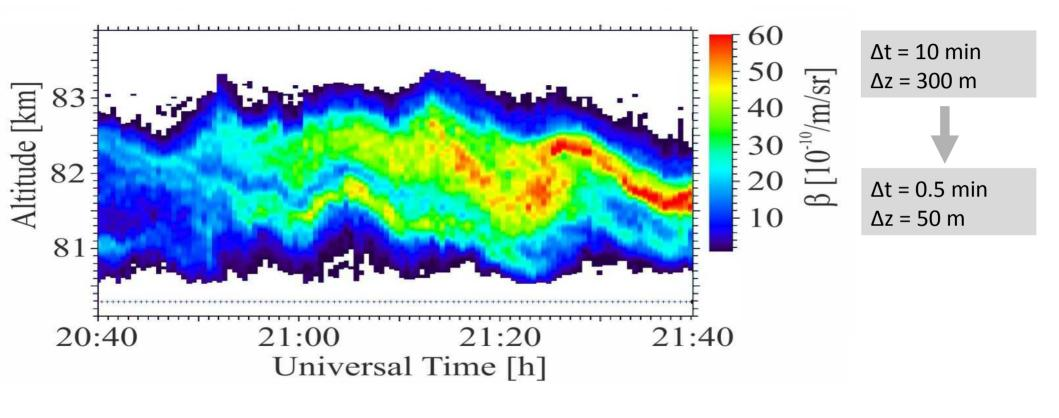


What causes the structures seen in NLC?

gravity waves?

turbulence?

How does a NLC look like in lidar (ALOMAR, 69N)





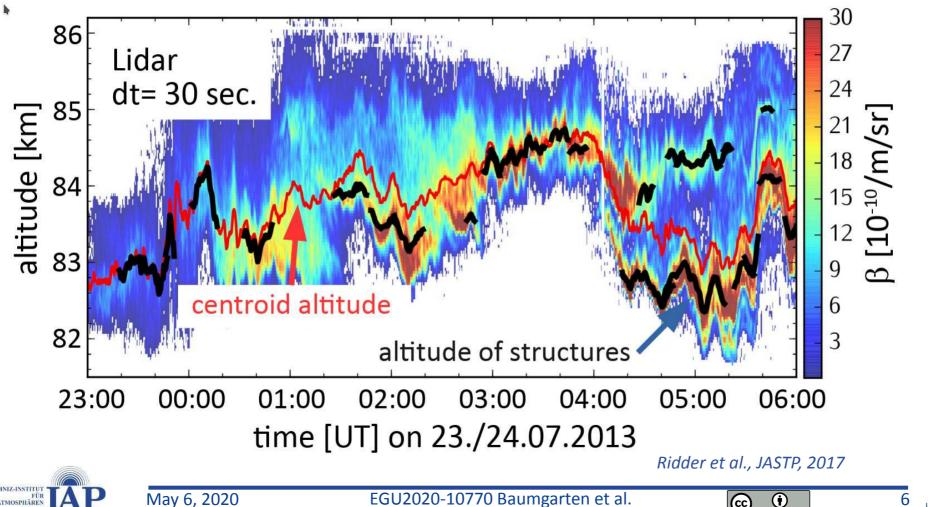
May 6, 2020

Kaifler et al. (ACP, 2013)

CC

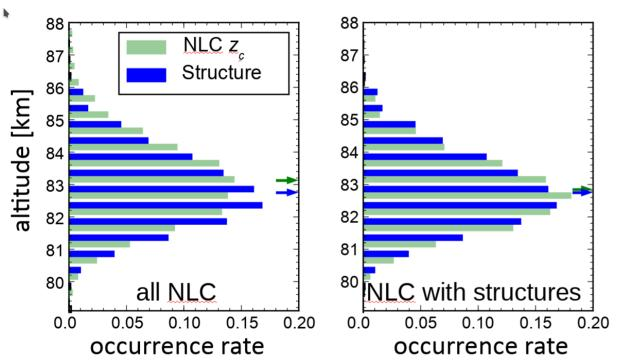


What is a structure in lidar observations of NLC?





Altitude of structures in NLC



- about 40% of NLC observations show structures on timescales of about 10 minutes
- Structures found often at the peak of the layer
- Altitude of structured NLC about 300 m below the altitude of all NLC

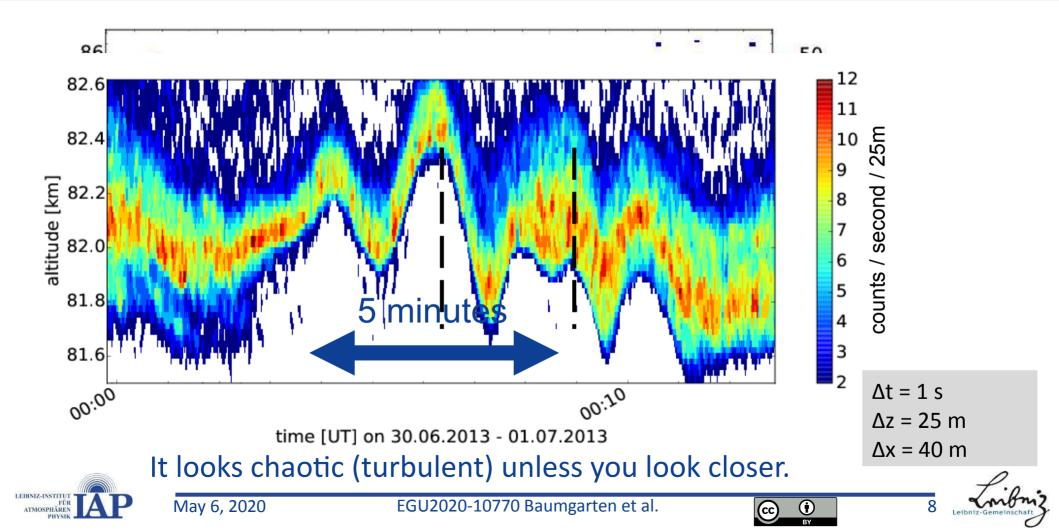
Ridder et al., JASTP, 2017

CC

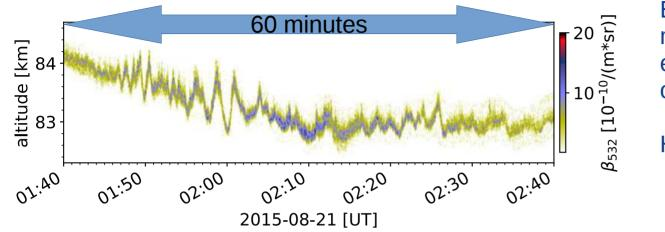




Do NLC show chaos or harmony?



How narrow are NLC layers?



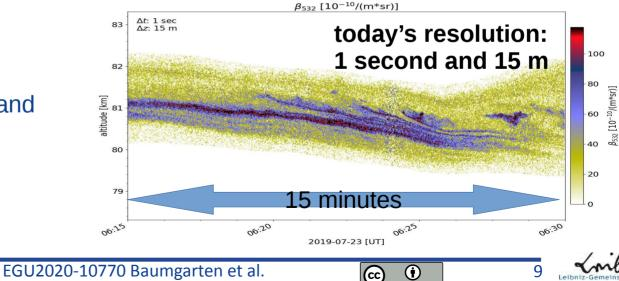
Extremely narrow layers are more valuable tracers as they are easier to understand when observed by camera.

How often do they exist?

You need both, high time and high spatial resolution

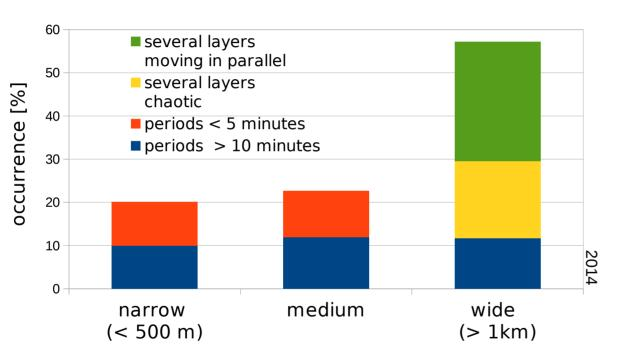
Recent upgrades of lasers and detection system:

We store arrival time of photons with 10 ns precision (\sim 1.5 m) Repetition rate: 2 x 100 Hz





How narrow do NLC get?



- We defined a new classification scheme based on the vertical and temporal evolution (lidar measurements).
- No templates available for automated detection (yet).
- Extremely narrow layers occur frequently (~20 %).
- Multi layer NLC with chaotic or harmonic variations of layers observed most often (~45 %).

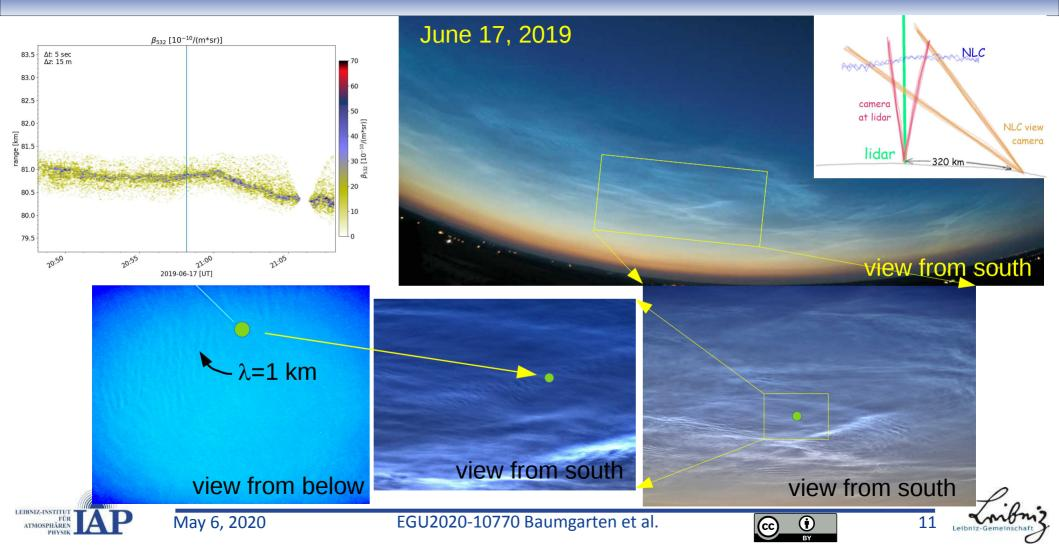


May 6, 2020





thin layered NLC above Kühlungsborn reveals multi scale dynamics



Summary

- lidar and camera: high resoution measurements of dynamics with resolutions of a few meters and seconds.
- observations show gravity waves and their transition to turbulence:
 - short period wavy structures likely due to local instabilities (turbulence generation).
 - chaotic bevahiour sometimes vanishes if investigated in more detail (< 30 seconds).
 - multiple layers of less than 50 m vertical extent (each) moving in parallel. How are they created?

