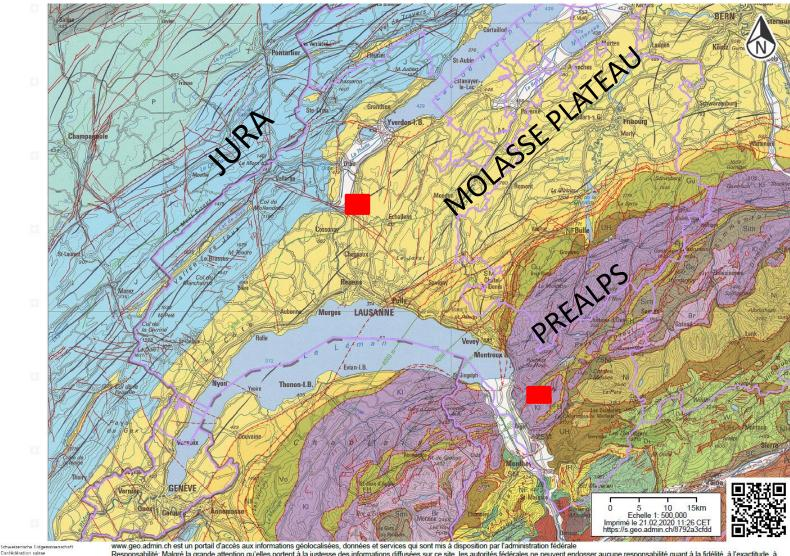
Geology mapping with an emphasis on the Quaternary deposits in the Swiss Prealps and Molasse Plateau

Valérie Baumann, Marc-Henri Derron, Jean-Luc Epard, Michel Jaboyedoff

Institute of Earth Sciences, University of Lausanne



Location for 2 test areas

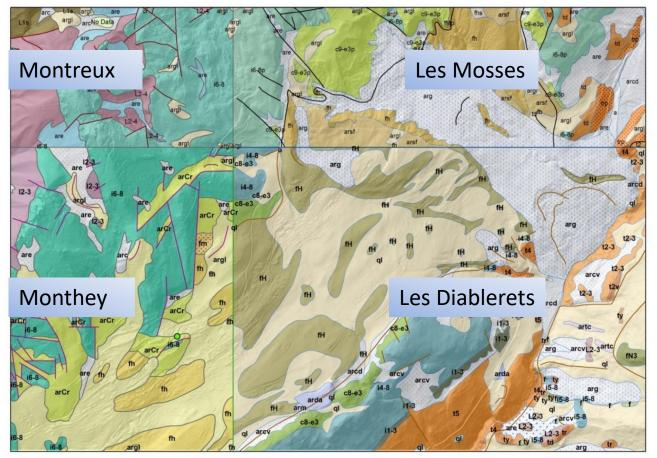


www.geo.aumin.cr rest un portain o acces aux informations geolocalisees, connees et services qui sont mis a disposition par fadministration redenate Responsabilité Malgré la grande attention qu'elles portent à la justesse des informations diffusées sur ce site, les autorités fédérales ne peuvent endosser aucune responsabilité quant à la fidélité, à l'exactitude, à l'actualité, à la fiabilité et à l'intégralité de ces informations. Droits d'auteur: autorités de la Confédération suisse. http://www.disclaimer.admin.ch/informations_juridiques.html © swisstopo



Confederazione Svizzera Confederazion svizra In collaboration with the cantons

Digital detailed geological maps (scale 1:25000)



Maps source: Atlas géologique 1:25000, Federal Office of Topography, swisstopo

Detailed geological maps have been produced for the whole Switzerland since about a century. In the last decades maps were converted to digital maps. However, often the limits for each formation (or name) are different from one sheet to the other.



UNIL | Université de Lausanne

Main Goals

- > Harmonise the different geological maps (scale 1:25.000)
- Improve the Quaternary deposits mapping of "canton de Vaud" in Switzerland

Methodology

The geology mapping was performed using different data:


- > The geological maps (scale: 1:25000)
- Geological publications for the studied areas
- High resolution LiDAR data and derived hillshades
- > Aerial photographs
- Boreholes data

and field work in order to solve specific problems



UNIL | Université de Lausanne

Hillshade map for the region of Leysin (Prealps)

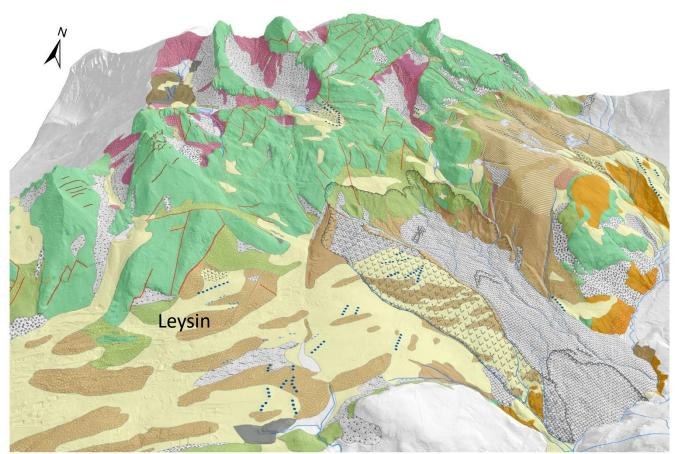


The hillshade is derived from high resolution LiDAR data (LiDAR 2015, Etat de Vaud). The possibility to remove the trees in the forested areas allows the detection and interpretation of new morphologic features.



UNIL | Université de Lausanne

3D geological map of the Leysin area (Prealps)



In order to produce the geological map for the test area from the 4 pre-existent geological maps, we adjusted and modified the geological limits for the different formations and linear structures, such as faults. Also, new glacial deposits related to the Last Glacial maximum (LGM) and paraglacial rock slope deformations have been mapped.

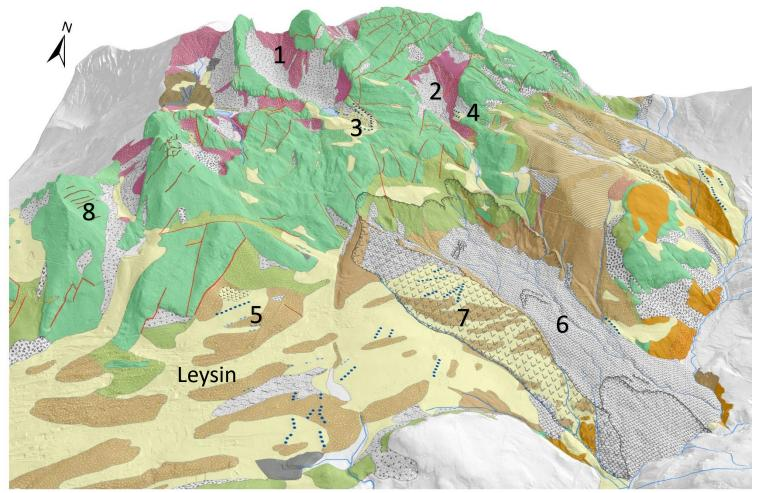


Légend





Geological map of the Leysin area (Prealps)

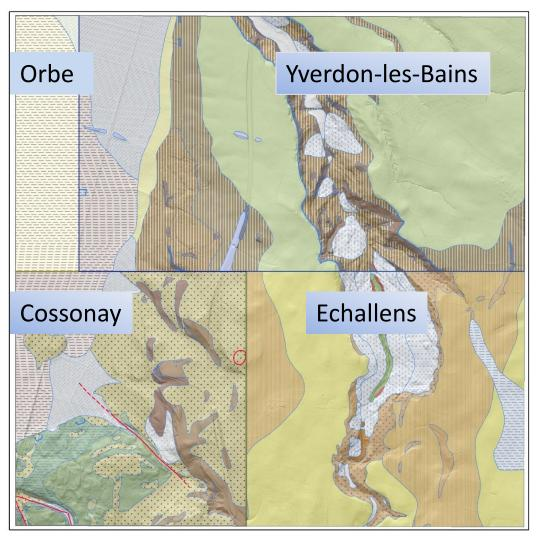


Glacial forms and deposits: (1) old glacial valley (2) glacial cirque (3) frontal moraine
(4) lateral moraine (5) terrace kame
Paraglacial rock slope deformations: (6) La Frasse landslide (7) gravitational slope
deformation (8) deep seated gravitational slope deformation



UNIL | Université de Lausanne

Digital detailed geological maps : Molasse Plateau



Maps source: Atlas géologique 1:25000, Federal Office of Topography, swisstopo



UNIL | Université de Lausanne

3D geological map of the molasse Plateau area



In order to harmonise the differences between the 4 maps we adjusted and modified the geological contours and standarized the geological formation names.

The molasse outcrops (brown color) limits have been modified and adjusted based on the erosional scarps New quaternary deposits (moraine, colluvium, landslides) have been mapped based on the terrain morphology and boreholes data.



СС

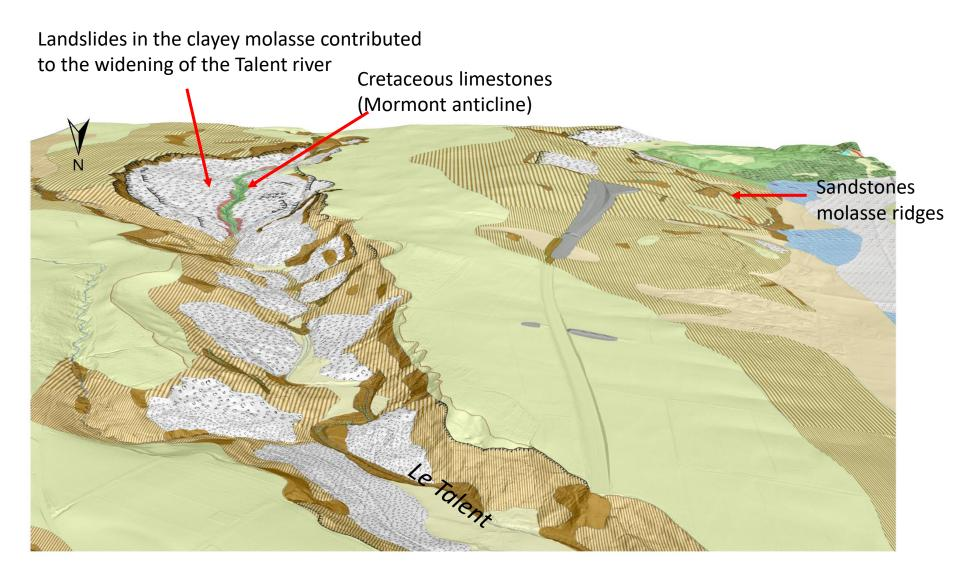
- Frash water limestone
 Sandstone type Goumoens
- ---- Gompholite

— Quarry --- Covered outcrop



UNIL | Université de Lausanne

3D Geological map view of the molasse Plateau area





Concluding remarks

In this study, different LIDAR-derived hillshade maps (using a variety of shading options) have been used to improve the delimitation of bedrock and Quaternary formation through morphological feature analysis.

In the case of the Molasse Plateau and the Leysin area where the outcrops are sparse, the boreholes gave us very valuable data for the geology mapping

In the case of the Prealps test area the spatial distribution of the structures (faults), the glacial erosive features (i.e. old cirques) and the gravitational slope deformations provide very interesting data for further analysis of the landscape evolution during the last glacial and interglacial periods.

In the case of the Molasse Plateau test area the Quaternary deposits mapping has been improved , but studies at a regional scale are still necessary.

Detailed bedrock and Quaternary mapping will provide very good information for the resource management, land planning and geo-hazards.



UNIL | Université de Lausanne