#### Climate Observations in 22 African Countries at 550 locations: the TAHMO Network

John Selker<sup>1</sup>, Nick van de Giesen<sup>2</sup> and Frank Annor<sup>3,4</sup>

<sup>1</sup>Biological and Ecological Engineering, Oregon State University, Corvallis, Oregon, USA (john.selker@oregonstate.edu) <sup>2</sup>Department of Water Resources, Delft University of Technology, Delft, Netherlands (n.c.vandegiesen@tudelft.nl) <sup>3</sup>Department of Water Resources, Delft University of Technology, Delft, Netherlands (f.o.annor@tudelft.nl) <sup>4</sup>Civil Engineering Department, Kwame Nkrumah University of Science & Technology, Kumasi, Ghana (foannor.coe@knust.edu.gh)


# SENSOR DESIGN



From many parts to all-inone station with no moving part & redundant sensors



# WEATHER & CLIMATE



Schools from the West and Global South get to learn from each other's climate and culture and both use the TAHMO data to improve their STEM education

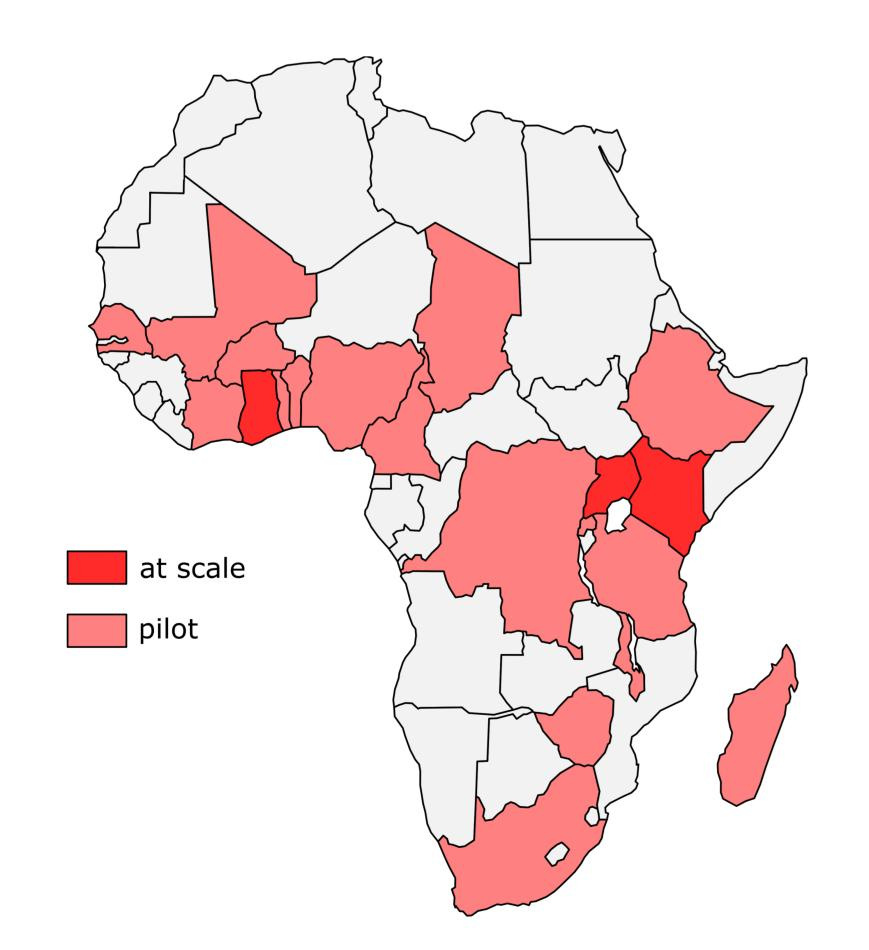
### ENTREPRENEURSHIP



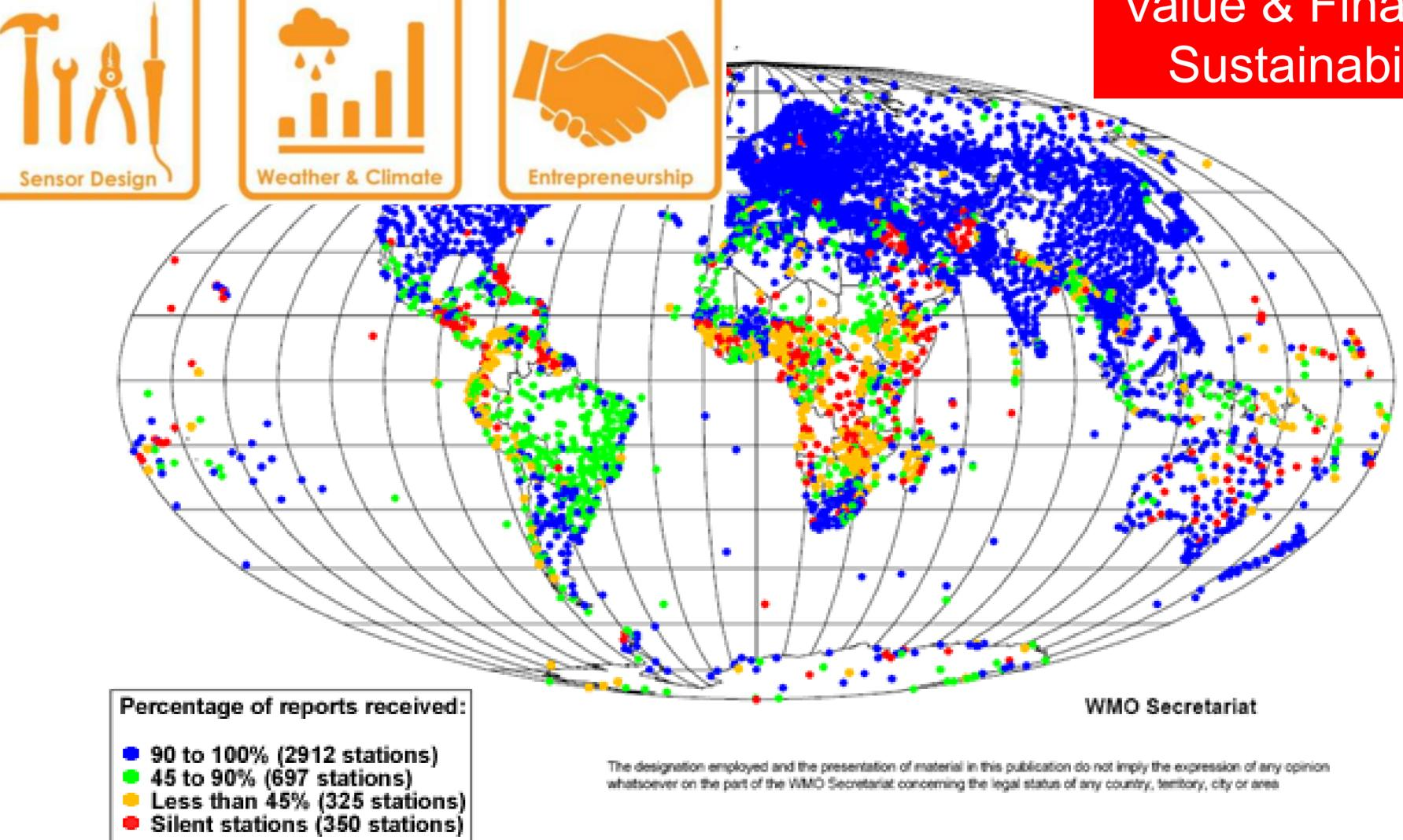
Watch a short documentary on **TAHMO** 

**Anticipated hardware value - US\$200** Current hardware value US\$2000

# TAHMO COUNTRIES



22 Countries and 550+ locations in **Sub-Saharan Africa** 



TAHMO's aim is to add 20,000 to the no. of blue (reporting) stations in Africa - we are at \*600 so far

Value & Financial Sustainability

- 1. How do we keep schools continuously motivated?
- 2. When should we reduce dependency on donor funding?
- 3. How can others contribute to or use our materials developed especially during COVID-19 online?
- 4. What should we expect from researchers who use the data?
- 5. Can we avoid the value of the data being diffused?
- 6. Who should pay for the maintenance of the stations?
- 7. How do we engage in more PPPs?











