

Institute for Water and River Basin Management Chair of Hydrology

HER: an information theoretic alternative for geostatistics

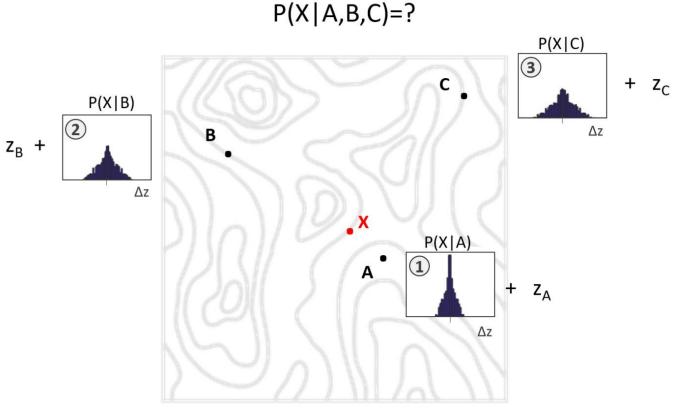
Stephanie Thiesen; Diego Vieira; Mirko Mälicke; Ralf Loritz; Florian Wellmann; Uwe Ehret

1 Introduction

The study proposes a stochastic, non-parametric, geostatistical estimator which combines measures of information theory with probability **aggregation method** for estimating the conditional distribution of a variable at an unsampled location. The method minimizes predictivity uncertainty, relaxes normality assumptions and therefore avoids the risk of adding information not present in the data. The approach is called histogram via entropy reduction (HER). We investigate the utility of our framework using different aggregation methods in a synthetically generated dataset from a known Gaussian process. We validate the efficacy of the method in ascertaining the underlying true field.

Example: Let's say we have measurements for the points A, B and C, and we want to predict the distribution of X.

With the spatial characterization step, we can associate the Δz



2 Method

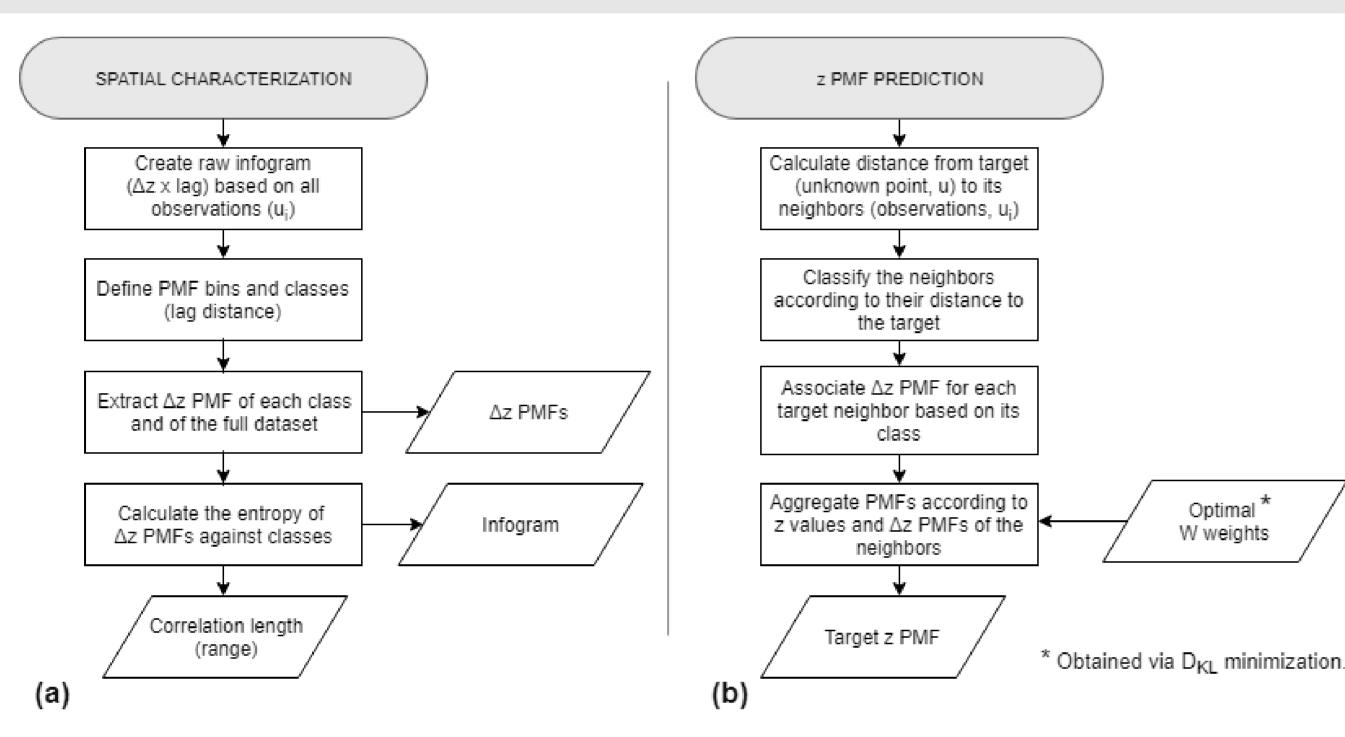


Figure 1: HER method. Flowcharts illustrating the a) spatial characterization, and b) probability mass functions (PMF) prediction.

distribution for each one of the points based on their distance class in relation to X, inferring P(X|A), P(X|B) and P(X|C).

Figure 3: Schematic example of HER.

Finally, for obtaining P(X|A,B,C), we combine these conditional probabilities applying an aggregation method, e.g., linear pooling or log-linear pooling.

3 Method application

This section presents three HER models variants Of applied to the long-range field with noise (LR1) with a >> of 600 learning subset observations (LR1-600). The data was generated from a known Gaussian process, as specified in Figure 4.

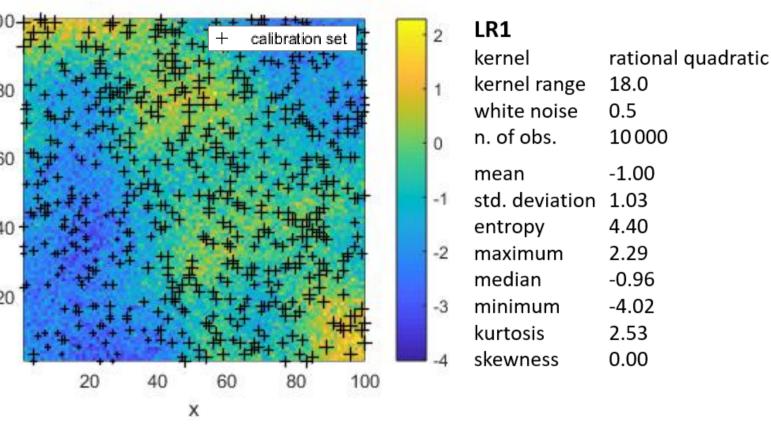
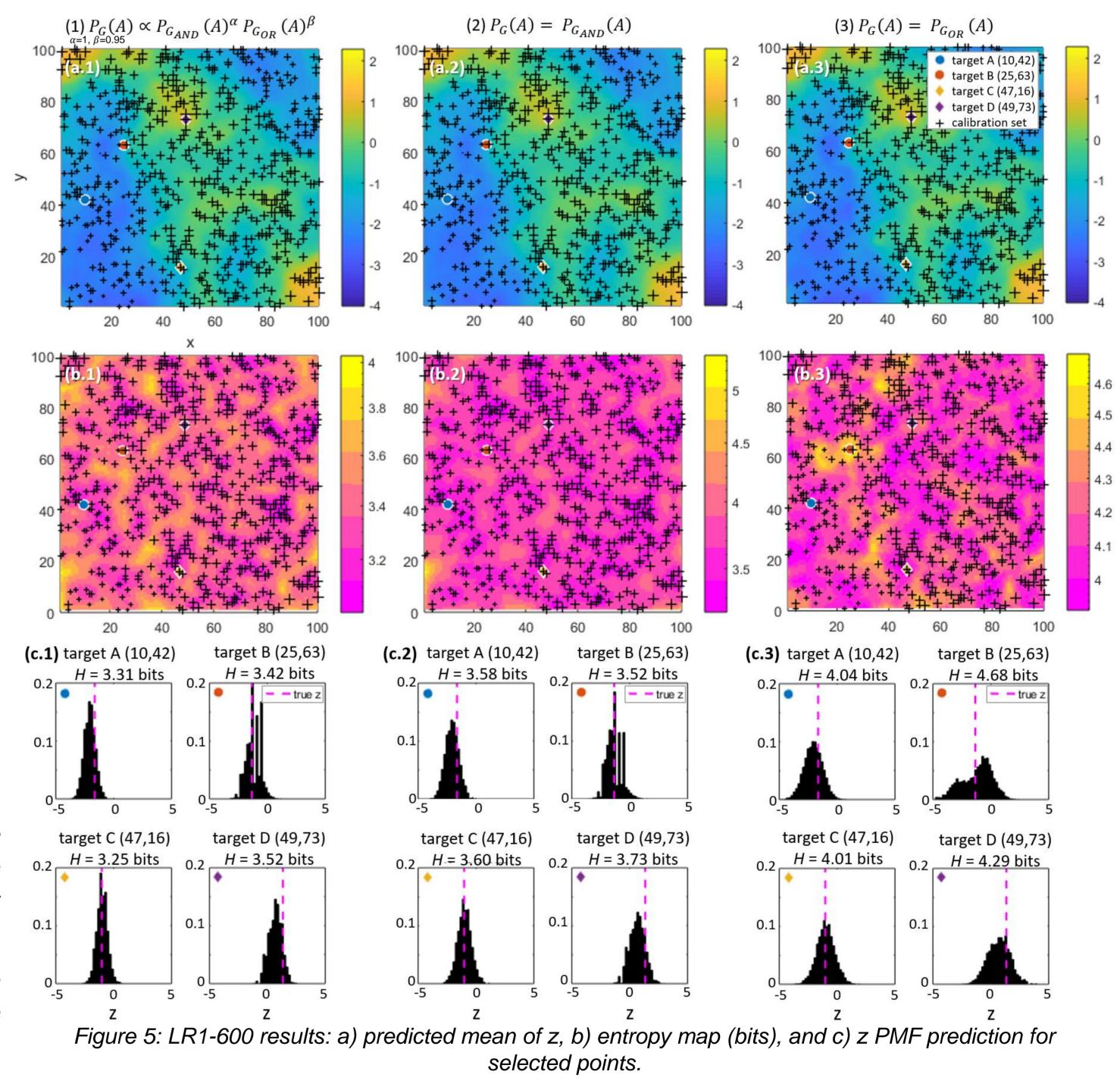


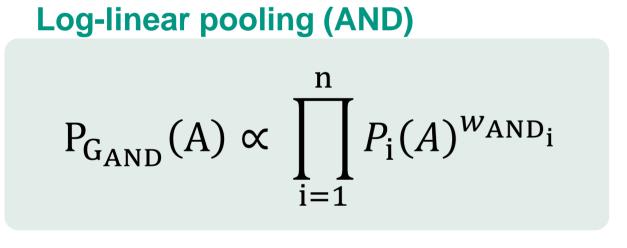
Figure 4: Synthetic fields and summary statistics.

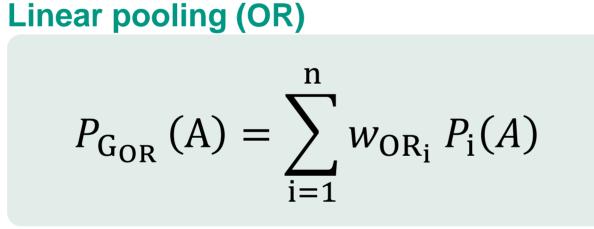




Probability aggregation:

$$P(A|D_1,\ldots,D_n) \approx P_{\mathcal{G}}(P(A|D_1),\ldots,P(A|D_n))$$





Entropy:

Kullback-Leibler divergence:

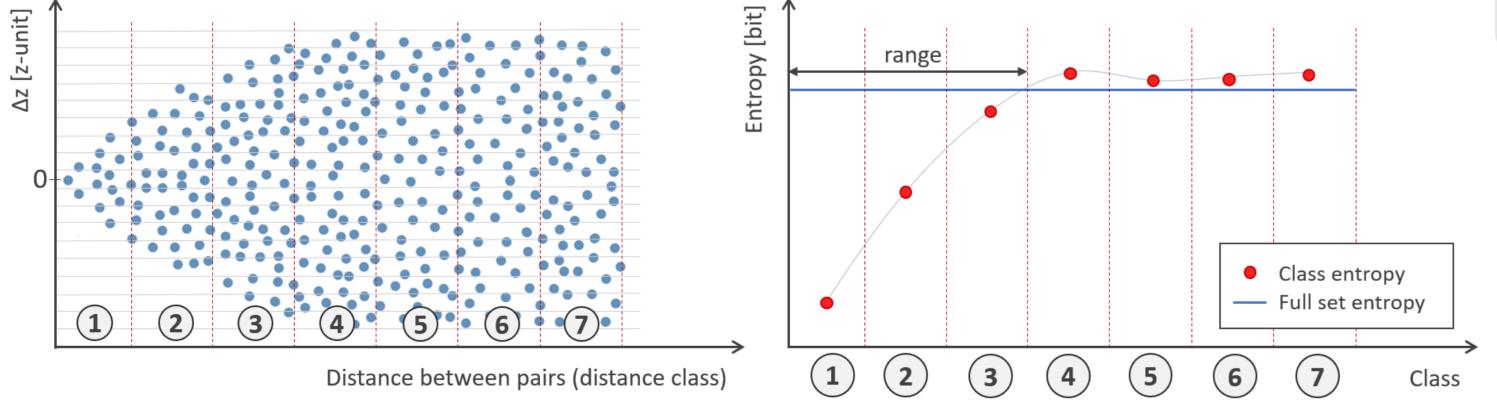
$$H(X) = -\sum_{x \in \chi} p(x) \log_2 p(x) \qquad D_{KL}(p||q) = \sum_{x \in \chi} p(x) \log_2 \frac{p(x)}{q(x)}$$

Predictions are directly based on empirical probability distributions, thus bypassing the usual steps of variogram fitting and normality assumption done in the traditional kriging method. In particular, the applied probability aggregation method provides a proper framework for uncertainty estimation that takes into account both the spatial configuration of the data as well as data values, while allowing to infer (or introduce) physical properties from the field under study.

4 Conclusions

(a) Infogram cloud

(c) Infogram



(b) Δz PMF by class and of the full dataset

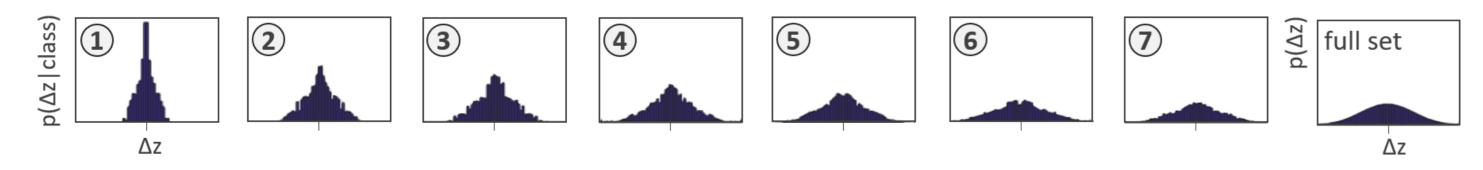


Figure 2: Spatial characterization. Illustration of the a) infogram cloud, b) Δz PMFs, and c) infogram.

- Novel non-parametric, probabilistic method for geostatistics;
- Flexible framework for inferring or introducing physical properties from a field under study;
- By construction, conditional distribution are estimated, taking into account not just the spatial configuration of data but also the data values; Robust against fitting of spatial correlation function;
- Competitive performance compared to popular benchmark models, namely ordinary Kriging and inverse of distance (not shown);
- HER brings a new perspective of spatial and uncertainty analysis to geostatistics, using the lens of information theory;
- Additional investigation is required to analyze the method in the face of spatio-temporal domains, probability and uncertainties maps, adding covariates.

KIT – The Research University in the Helmholtz Association

EGU2020: Sharing Geoscience Online 4th - 8th of May 2020

