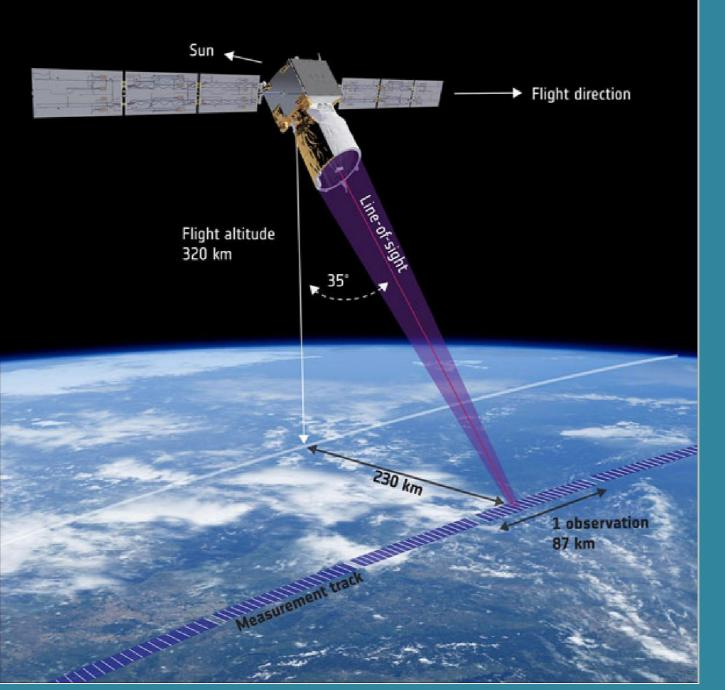
AEOLUS weekly mission planning concept and strategy

Marta De Laurentis⁽¹⁾ (marta.de.laurentis@esa.int), Loretta Mizzi⁽²⁾, Luca Mellano⁽¹⁾ and Peggy Fischer⁽³⁾ (1) Rhea Italia S.p.A., Italy; (2) Leonardo S.p.A., Italy; (3) ESA-ESRIN, Italy

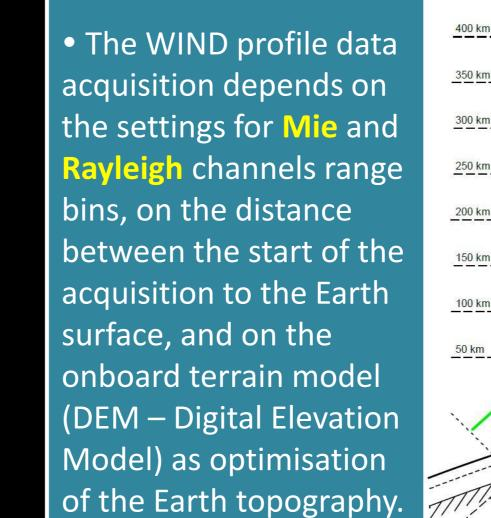


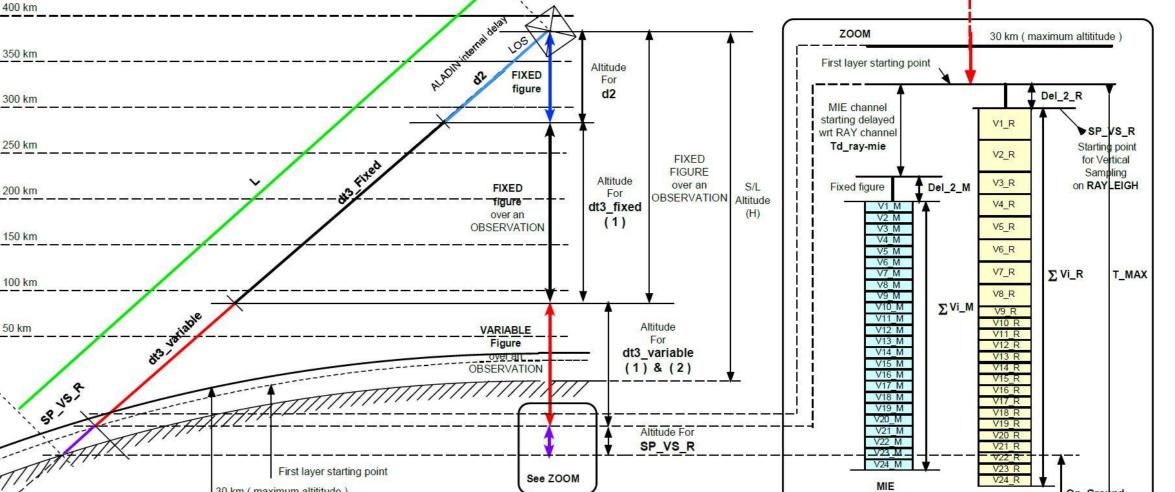
Introduction

- In this poster we present the concept and strategy of the AEOLUS weekly mission planning, in particular for the ALADIN instrument.
- The preparation of the routinely planning is one of the task of the AEOLUS PDGS (Payload Data Ground Segment) in ESRIN. The planning is prepared via the **MMPF** (Mission Management and Planning Facility) tool and other supporting tools, and includes the following activities: weekly mission analysis, satellite and instrument requirements check, files preparation and dissemination, configuration control of the instrument parameters.
- The planning is built as a timeline of requests, for alternating WIND profile acquisitions (with different settings) and maintenance & calibration activities. Additional special activities can also be included. The satellite repeat cycle is 111 orbits length, span exactly one calendar week. The baseline planning is therefore covering one week, from Monday at 00:00 up to Sunday evening at 24:00.



Range Bin Settings





The planning is prepare one week in advance, then is sent to FOS (Flight Operations Segment), which prepare the sequence of telecommands and uplink them to the satellite.

WIND 2 WIND 1 WIND 2 WIND 1 WIND 1 WIND 3 WIND 1

Wind measurements

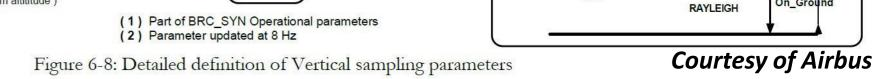
- The Range Bin Settings for global WIND profiles are mainly based on latitude bands and seasonal variation.
- In the figure below, two pictures show the definition of latitude zones for the Winter season (upper panel) – applied from mid October 2019 until mid April 2020 – and for the Summer season (lower panel) – applied from mid April onwards.

Winter season North PSCs ExtraTropics

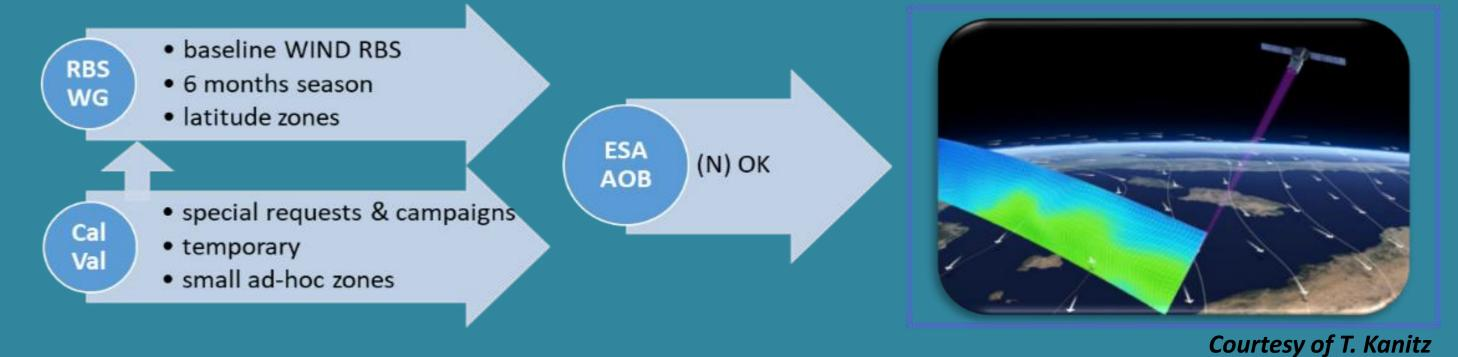
- In addition WIND measurements can be also optimized at regional level in specific small zones interested by validation campaigns and reference observations. In the pictures, two black boxes are shown indicating current special acquisitions over south-east Mediterranean for reference aerosol measurements, and south Chile.
- The red circles are instead indicating the network of AEOLUS CalVal ground based sites.
 - Although not exercised yet, sudden events like desert dust, smoke from fires, volcanoes eruption, etc. might be also observed by planning them in a

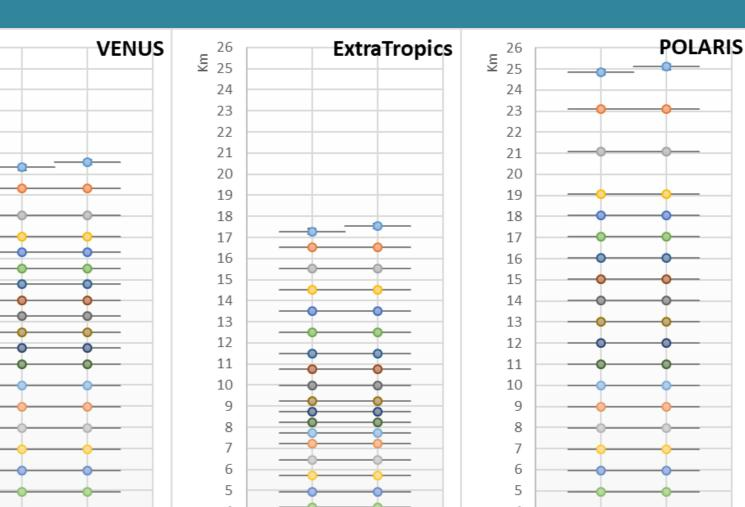


) Part of BRC_SYN Operational parameters (2) Parameter updated at 8 Hz

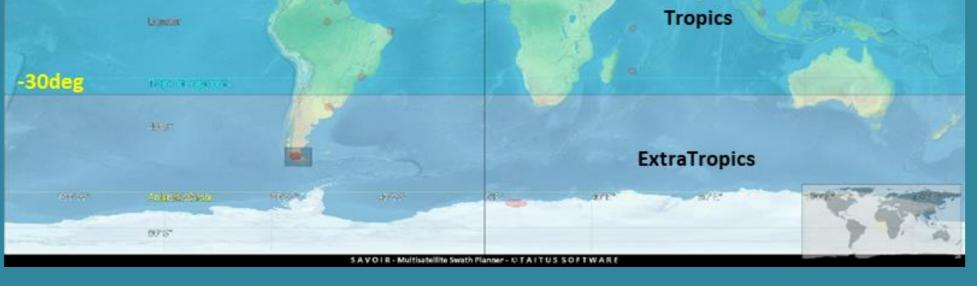


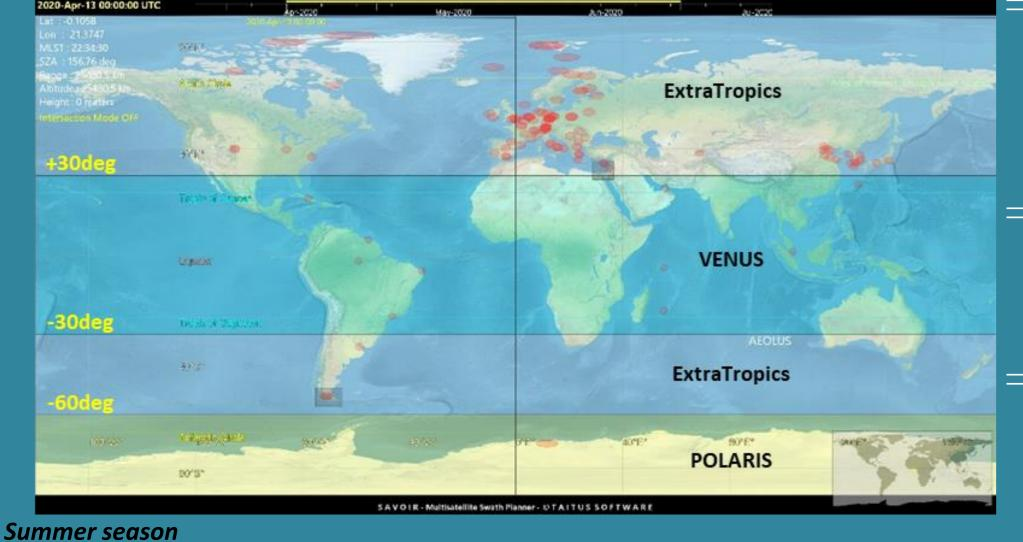
- The Range Bin Settings for global WIND acquisitions are defined by the RBS Working Group (RBS WG), a group of different entities including representative from AEOLUS SAG (Science Advisory Group), CalVal and Campaigns PIs (Principal Investigators), DISC (Data, Innovation, and Science Cluster) team.
- All changes to the baseline acquisition scenario must be anyway authorized by the ESA Aeolus Operations Board (AOB).





- The plots below show the Rayleigh measurements altitude on WGS84 ellipsoid taken from the AEOLUS L1b products (on the left) along one full orbit (on the right).
- In the plots the alternation of different WIND RBS altitudes can be easily recognize, as for the planning on the upper left panel (see reference arrows).
- Lower Rayleigh altitudes follow the behavior of the terrain model along the orbit. The color code provides the HLOS (Horizontal Line-Of-Sight) wind speed.

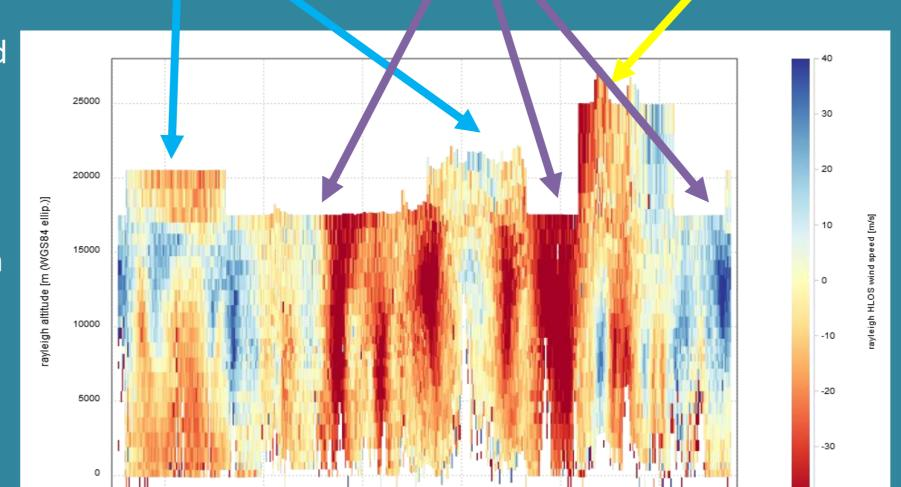




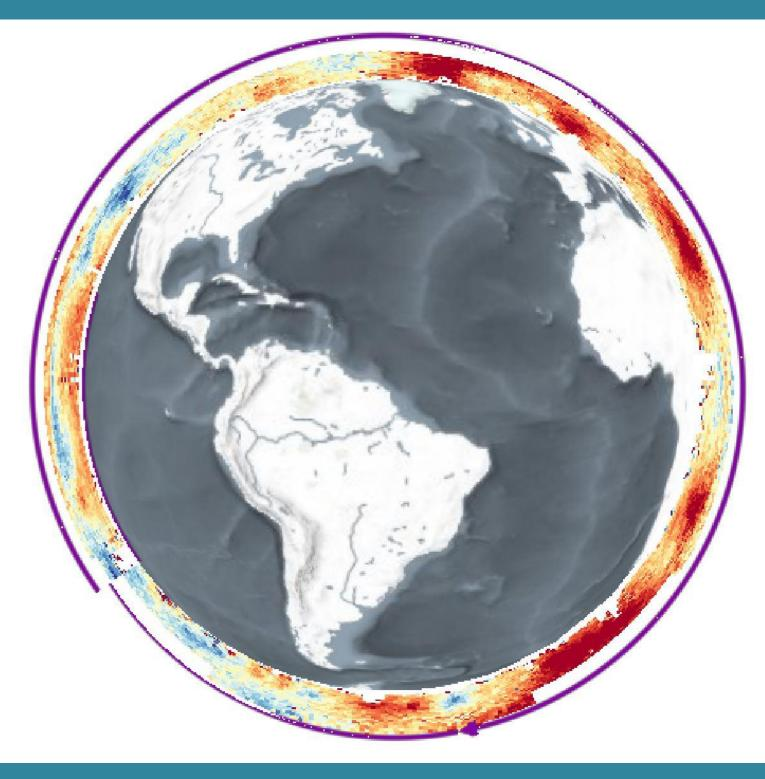
very short time.

- The RBS for summer season WIND profiles are shown in the plot on the right (upper panel). Three different settings are applied for:
- the tropical belt, NWP oriented setting influenced to support measurements for vertical momentum flux, called VENUS (VErtical momeNtum flUxeS) \Rightarrow south pole, for the observation
- of polar stratospheric clouds and vortex, called **POLARIS** (POLAR Instrument Setting) \Rightarrow and the remaining zones
- (ExtraTropics).





L1b products are plotted with VirES tool – https://aeolus.servic

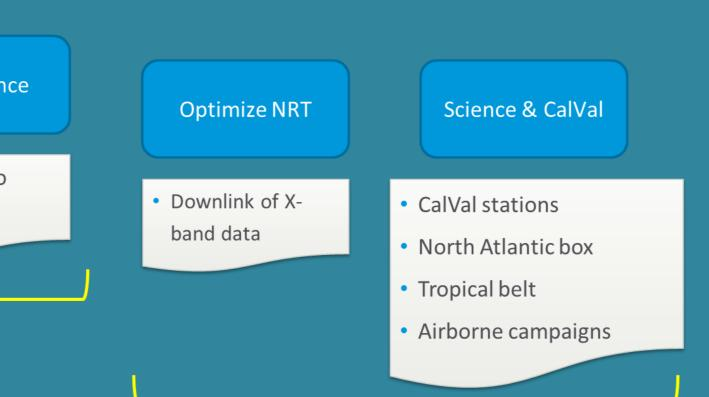


Maintenance and calibration activity

- In order to ensure healthy operations of the laser and the ALADIN instrument more in general, a sequence of inflight activities must be performed during the whole lifetime of the satellite. The Maintenance and Calibration Sequence (MCS) was already foreseen before the launch and was revised at the end of the IOCV (In-Orbit Commissioning Verification).
- Currently a number of calibrations are planned routinely every week, while some activities are planned from time to time, but all of them are commanded following a predefined sequence of planning requests and by tuning some of the thousands instrument parameters setting: this is the most critical task of the mission planning. In addition each time a maintenance activity is required, a deep analysis is needed in order to verify mission system requirements and constraints, in order to optimize calibration performance, NRT data production and science and Cal/Val needs. • The following routine System calibrations are planned requirements (FOM) every week: Performance Science & CalVal **Optimize NRT** \Rightarrow **IRC** – Instrument Lunar Eclipse **Response Calibration** Moon Blinding • High albedo (in nadir attitude mode) Downlink of X-CalVal stations Sun Limb Cloud-free band data \Rightarrow **ISR** – Instrument Spectral North Atlantic box Registration Tropical belt 1st priority

| IRC | ISR | LBM | IDC | DUDE |
|--|---|--|--|--|
| No X-band data down-link during nadir attitude | | | | |
| No Sun limb during slew manoeuvres [Sun is +/-2deg from the Earth limb] | | | | |
| No Moon blinding during nadir pointing | | | | |
| | | Sun Elevation Angle at the satellite >-30deg | Sun Elevation Angle at the satellite >-30deg | |
| | | | _ | Sun Elevation Angle at the surface < -7deg |
| High surface albedo [index >0.8] - based on ADAM albedo maps | High surface albedo [index >0.8] - based on ADAM albedo maps | Low surface albedo [index <0.8] - based on ADAM albedo maps | High surface albedo [index >0.8] - based on ADAM albedo maps | Low surface albedo [index <0.8] - based on ADAM albedo maps |
| Cloud-free conditions [optical thickness <0.05] - based on climatological maps | | | Cloud-free conditions [optical thickness <0.05] - based on climatological maps | |
| Avoid ground-based CalVal stations [radius =150km] | Avoid ground-based CalVal stations [radius =150km] | Avoid ground-based CalVal stations [radius =150km] | Avoid ground-based CalVal stations [radius =150km] | Avoid ground-based CalVal stations [radius =150km] |
| Avoid Northern Atlantic area for NWP | Avoid Northern Atlantic area for NWP | Avoid Northern Atlantic area for NWP | Avoid Northern Atlantic area for NWP | Avoid Northern Atlantic area for NWP |
| Avoid tropical belt [+/-25deg] | Avoid tropical belt [+/-25deg] | Avoid tropical belt [+/-25deg] | Avoid tropical belt [+/-25deg] | Avoid tropical belt [+/-25deg] |
| Within 24 hours from ISR | Within 24 hours from IRC | Within 24 hours from IDC | Within 24 hours from LBM | 4 measurements per day, every ~6 hours |
| | | | | |

- \Rightarrow LBM Laser Beam Monitoring
- \Rightarrow **IDC** Instrument Defocus Characterisation
- \Rightarrow **DUDE** Down Under Dark Experiment
- Additional maintenance activity are planned with a lower frequency:
- \Rightarrow LFA Laser Frequency Adjustment
- \Rightarrow RCT Rayleigh Cover Temperature adjustment
- \Rightarrow **ITR** Instrument Telescope Refocussing
- \Rightarrow TxA Sensitivity Test
- \Rightarrow Cold Plate Sensitivity test
- In the pictures an example of the IRC requirements and constraints priorities is reported, together with the plot of the selected baseline track over Antarctica.
- In the table on the right, the requirements for the other weekly calibrations and the following selected locations.





 Antarctica in spring Antarctica as baseline South hemisphere and summer Arctic ocean + oceans Antarctica South Pacific ocean Arctic ocean + Greenland from May North Russia + north Greenland in autumn Pacific ocean to August and winter

MISSION HISTORY:

The full history of AEOLUS mission operations is recorded live on the following CalVal ESA page: https://www.aeolus.esa.int/confluence/display/CALVAL/Schedule+Aeolus