

### On the characterisation of open-flow seeding conditions for image velocimetry techniques using UASs

S. F. Dal Sasso<sup>1</sup>, A. Pizarro<sup>1</sup> and S. Manfreda<sup>2</sup>

<sup>1</sup>Department of European and Mediterranean Cultures (DICEM), University of Basilicata, Matera, Italy silvano.dalsasso@unibas.it; alonso.pizarro@unibas.it <sup>2</sup>Department of Civil, Architectural and Environmental Engineering, University of Naples Federico II, Napoli, Italy

salvatore.manfreda@unina.it



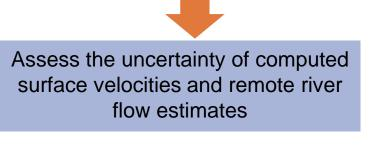




# **Motivations & Objectives**

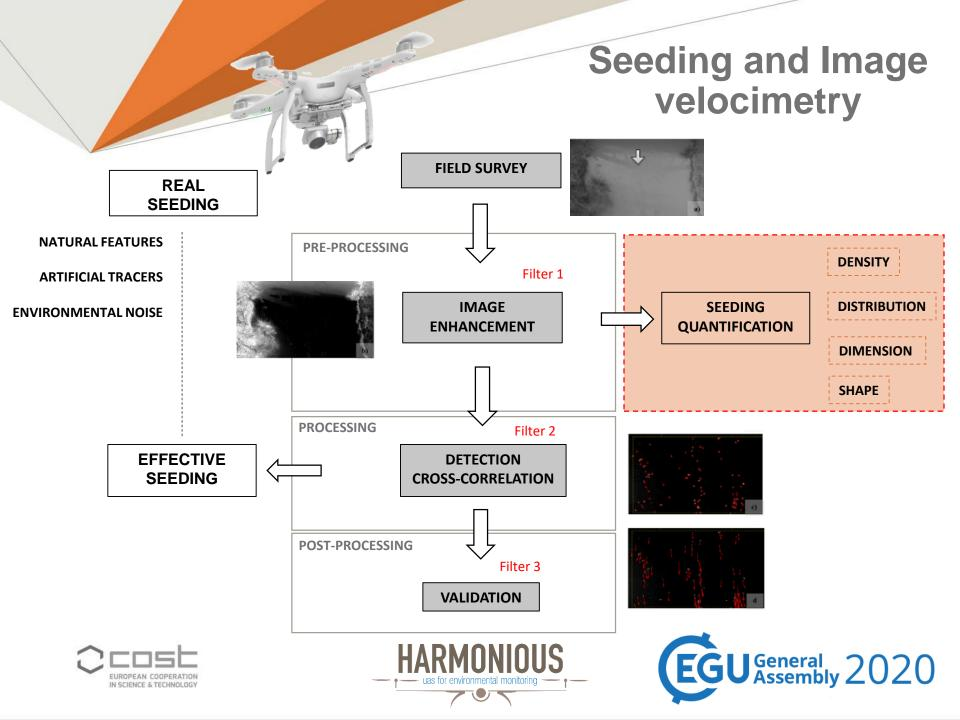
Nowadays the implementation of optical methods in hydrological monitoring suffers the influence of seeding characteristics and environmental conditions

- Priori quantification of seeding characteristics in terms of seeding density, spatial distribution of tracers and coefficient of variation of area in the ROI
- Statistical evaluation of the influence of seeding characteristics on PTV and LSPIV technique accuracy based on field experiments











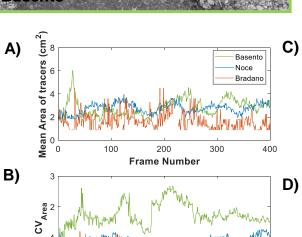
## **Field experiments**



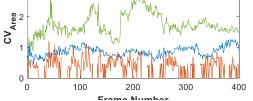
# Seeding characterisation



 $\times 10^{-3}$ 



1m



**EGU** General Assembly 2020

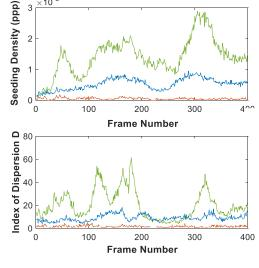
A) Seeding density (particles per pixel)

B) Index of dispersion: D =  $\sigma^2/\mu$ 

C) Mean area of tracers (cm<sup>2</sup>)

D) Coefficient of variation of tracers' area







• For each case study, PTV and LSPIV techniques were applied considering five different sets of images (FWs).

Frame windows	FW1	FW2	FW3	FW4	FW5
Frames	1-100	26-125	51-150	76-175	101-200

• For each FW, the average of absolute errors calculated for the different measurement locations was computed and correlated.

 $\epsilon = ((U_c - U_m)/U_m) = 100$ 

• Multiple linear regression analysis was performed to statistically evaluate the significance of the investigated seeding parameters.





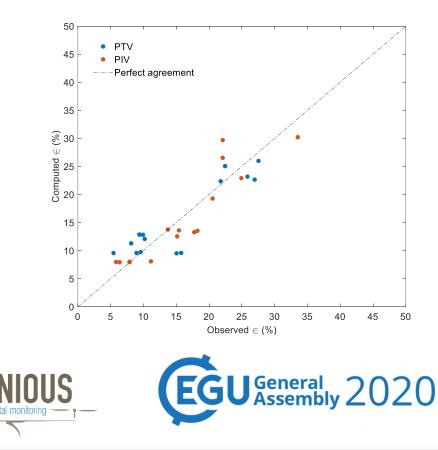


## **Results and discussion**

 $e = c_1(\rho/\max(\rho)) + c_2(\nu/\max(\nu)) + c_3(CV_{area}/\max(CV_{area}))$ 

	<i>c</i> <sub>1</sub>	<i>c</i> <sub>2</sub>	<i>c</i> <sub>3</sub>	<b>R</b> <sup>2</sup>	p-value
PTV	-14.6932	2.9118	35.7002	0.8001	0.0001
LSPIV	-18.5738	21.0869	26.0480	0.8083	0.0000

- The three metrics have a similar statistical significance (Table). It can be observed the negative correlation between the absolute error and the seeding density and the positive correlation with the index of dispersion and coefficient of variation of tracers' area.
- The Figure shows the error predicted by the multiple regression analysis vs error observed with the PTV and LSPIV techniques.





# Conclusions

- ✓ In this work three metrics based on seeding density, index of dispersion, and spatial variance of tracers' were adopted for the characterization of seeding in the field.
- ✓ Statistical analysis of field results show that the these metrics have a significant contribution to the velocity estimation accuracy.
- ✓ A priori evaluation of flow seeding conditions can allow to choose the best frame footage for the image velocimetry analysis.
- ✓ Further investigation are necessary along with the application of these ideas to case studies with very different field conditions.







#### References

- ✓ Dal Sasso S. F., Pizarro A., Manfreda S. Metrics for the quantification of seeding characteristics to enhance image-velocimetry performances in rivers, Submitt. to Remote Sens., 2020.
- ✓ Dal Sasso, S. F., Pizarro, A., Samela, C., Mita, L. and Manfreda, S. Exploring the optimal experimental setup for surface flow velocity measurements using PTV, Environ. Monit. Assess., 190(8), 2018.
- ✓ Manfreda S., Dal Sasso S. F., Pizarro A., Tauro F. New Insights Offered by UAS for River Monitoring. In Applications of Small Unmanned Aircraft Systems, 2019.
- ✓ Perks M., Dal Sasso S. F., Hauet A., Le Coz J., Pearce S., Peña-Haro S., Tauro F., Grimaldi S., Hortobágyi B., Jodeau M., Maddock I., Pénard L., Manfreda, S. Towards harmonization of image velocimetry techniques for river surface velocity observations, Earth Syst. Sci. Data Discuss.
- Pizarro A., Dal Sasso S. F., Perks M., Manfreda S. Spatial distribution of tracers for optical-sensing stream surface flow monitoring. Hydrol. Earth Syst. Sci. Discuss. 2020.





