

Exploring the links between hydrological forecast skill and multiple flood hazard drivers in southern Africa




🍠 @andrea_ficchi

5 @FATHUM_NERC



Science for Humanitarian Emergencies SHEAR & Resilience a.ficchi@reading.ac.uk

http://blogs.reading.ac.uk/fathum/





2. ECMWF

Andrea Ficchí (1),

Hannah Cloke (¹), Ervin Zsoter (²),

Christel Prudhomme⁽²⁾, and

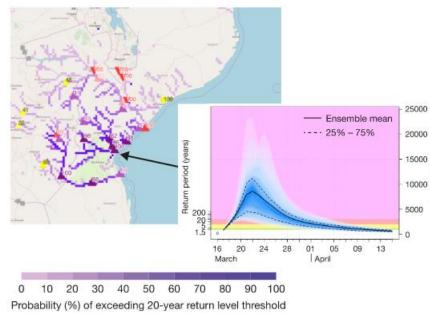
Elisabeth Stephens (1)

1. University of Reading, UoR

#shareEGU20 EGU 2020, 8 May 2020 D187 | EGU2020-17754

Research Questions

- Is there any strong link between flood forecast skill and meteorological drivers of flooding, such as Tropical Cyclones?
- Is forecast skill sufficient to provide actionable information for humanitarian agencies, e.g. support Forecast-based Financing (FbF) protocols (i.e. allocating humanitarian cash ahead of extreme events)?
- How extreme are the characteristics of riverine floods from TCs in Mozambique compared to other types of drivers? Are flood characteristics, such as flood timing and duration, more predictable for TCs-driven events?



Flood forecasts issued on 16 March, ahead of TC Idai's floods, from Copernicus Emergency Management Service-GloFAS (http://www.globalfloods.eu/)



International response teams deploy helicopters and WFP trucks at Beira Airport on 20 March 2019, to supply products for humanitarian support (Jorge Rungo, FATHUM, Mozambique)



People gather on the roof of a house submerged by floods in Buzi on March 18, 2019 (INGC and Jorge Rungo, FATHUM, Mozambique)



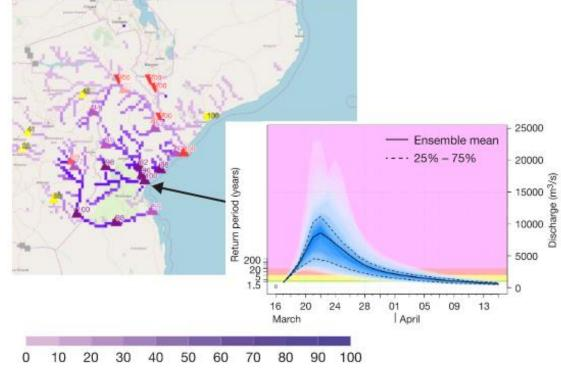


Forecast data and model: the Global Flood Awareness System (GloFAS)

- **Copernicus Emergency Management Service (CEMS) delivered by European Commission and ECMWF**
- **Real-time probabilistic flood warnings**
- □ Transboundary operational system
- Open access: <u>http://www.globalfloods.eu</u>
- GloFAS inputs: hydro-meteorological initial conditions & meteorological forecasts from the ECMWF ensemble NWP (IFS, 51 members)
- GloFAS couples the **HTESSEL** land-surface model with the **LISFLOOD** hydrological and channel routing model

Data used:

- GloFAS extended-range reforecasts with 30-day lead time (Alfieri et al. 2013) over the period 1997-2019
- GloFAS reanalysis (w/ ECMWF reanalysis as inputs, i.e. ERA-I/Land and ERA5; Balsamo et al. 2015; Harrigan et al. 2020) over the period 1979-2019

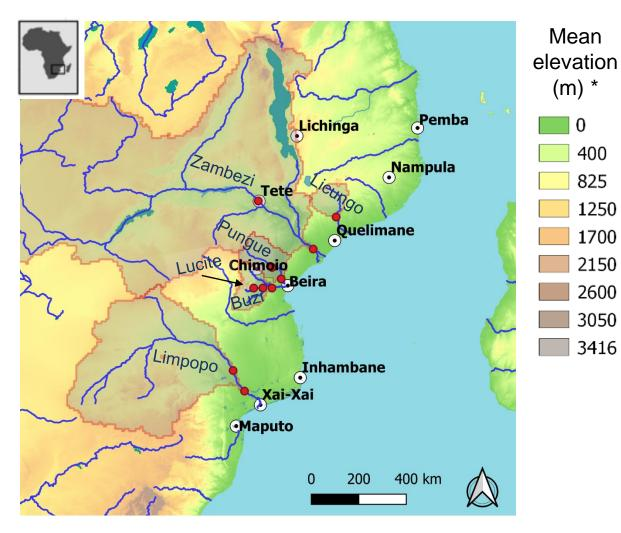


Probability (%) of exceeding 20-year return level threshold

Flood forecasts issued on 16 March 2019, ahead of Idai's floods, from GloFAS (*Magnusson et al. 2019*)



Case studies and observations in Mozambique



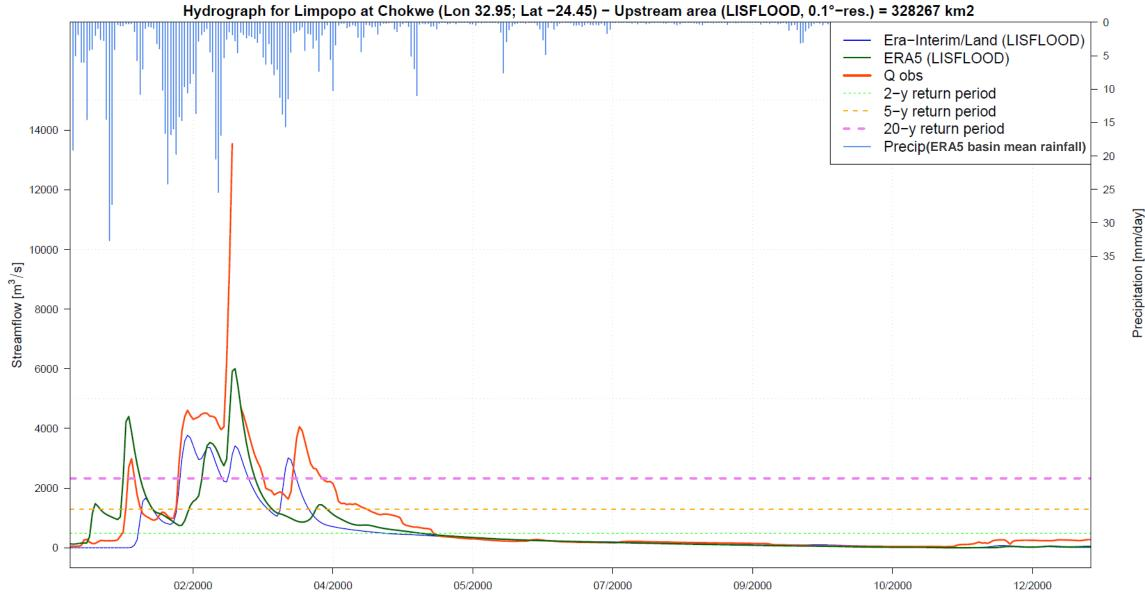
- River gaging station
 - River basin boundaries (elevation color shaded *)

- **6 basins selected based on their interest as FbF pilots** by Mozambique Red Cross (CVM):
 - Zambezi (area > 1.35M km²)
 - Limpopo (catchment area > 330k km²)
 - Pungwe (area ~30k km²)
 - Buzi (area ~ 26k km²)
 - Licungo (area ~ 20k km²)
 - Lucite, Buzi tributary (area ~4.8k km²)
- River flow observations available at 10 points across these 6 major basins of Mozambique (source: DNGRH, Mozambique): daily over ~1973-2018
- Stratification of flood events based on TC- and non-TC- driven events, around 50% each
- Over the period 1948-2008, landfalling tropical systems (cyclones, depressions, storms and lows) from the southwest Indian Ocean contributed to *"about 50% of widespread heavy rainfall events"* (Malherbe et al. 2012)

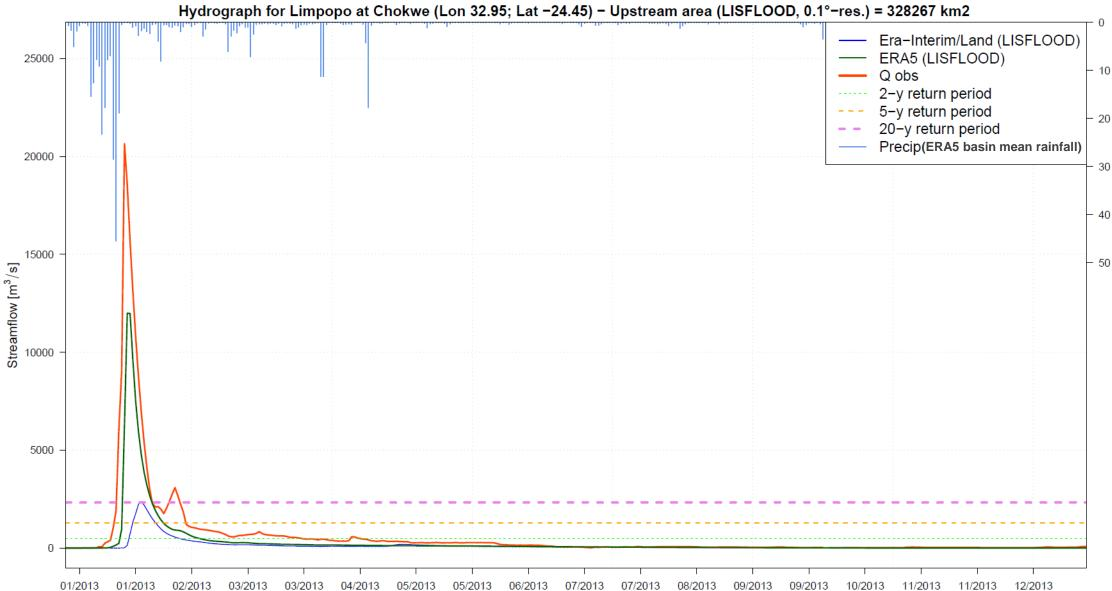


Example of TC-driven event: 2000 flood in the Limpopo (TC Eline)

EXAMPLE 1/2: TROPICAL CYCLONE-DRIVEN FLOODS



Example of non-TC-driven event : 2013 flood in the Limpopo (heavy rainfall) EXAMPLE 2/2: NON-TC-DRIVEN FLOODS



Precipitation [mm/day]

Perspectives: ongoing work and open questions

- Calculation of user-relevant skill metrics, e.g. False Alarm Ratios and ROC curves discriminating between TC- and non-TC-driven flood events...
 - What are the skilful lead times in each basin?
 - Are there differences in skill between the samples of TC- and non-TC-driven events?
 - Are flood characteristics, such as flood timing and duration, more predictable for TC-driven events?
 - How forecasts of flood timing compare with a reference climatology (Ficchi and Stephens, 2019)?
- Non-TC-driven floods in Mozambique can be as devastating and extreme in magnitude as TC-driven (e.g. 2013 vs. 2000 floods in the Limpopo basin) → are there differences in other flood characteristics?
- Constant dialogue and effective communication with humanitarians and DMs, to exchange on the relevant information for action, and build trust in the forecasts when/where possible
- Reflect on the many challenges of real-time flood forecasting and forecast evaluation for FbF & humanitarian action, e.g. tailoring information based on users needs and actions, knowing what users want and who they are (e.g. Coughlan de Perez et al. 2016; Emerton et al. 2020, under review)



Any questions? This is still ongoing work, any comments or remarks on concepts and design are very welcome! Thank you!



Limpopo River at Macarretane Dam, Mozambique, 16 September 2019

(Photo: Andrea Ficchì)

Dr Andrea Ficchì, Prof Hannah Cloke, Ervin Zsoter, Prof Christel Prudhomme, and Dr Elisabeth Stephens

Special thanks to Janio Dambo and Hanne Roden (CVM – Mozambique Red Cross), Joaquim Cuna (University of Maputo), Jose Malanco and Isac Filimone (DNGRH, Mozambique), Dr Rebecca Emerton (UoR), Helen Titley (UK-Met Office, UoR), Dr Laurence Hawker (University of Bristol) and Dr Shaun Harrigan (ECMWF), for the many exchanges and ongoing collaboration.

a.ficchi@reading.ac.uk








References

- Alfieri et al. (2013). GloFAS global ensemble streamflow forecasting and flood early warning. HESS
- Balsamo et al. (2015). ERA-Interim/Land: A global land surface reanalysis data set. HESS
- Coughlan de Perez et al. (2016). Action-based flood forecasting for triggering humanitarian action. HESS
- Emerton et al. (*under review*). Emergency flood bulletins for Cyclones Idai and Kenneth: the use of global flood forecasts for international humanitarian preparedness and response. *International Journal of Disaster Risk Reduction*
- Ficchi and Stephens (2019). Climate Variability Alters Flood Timing Across Africa. Geophysical Research Letters
- Harrigan et al. (*under review*). GloFAS-ERA5 operational global river discharge reanalysis 1979–present. *ESSD*
- Magnusson et al. (2019). ECMWF works with universities to support response to tropical cyclone Idai. *ECMWF Newsletter* (<u>https://www.ecmwf.int/en/newsletter/160/news/ecmwf-works-universities-support-response-tropical-cyclone-idai</u>)
- Malherbe et al. (2012). Tropical systems from the southwest Indian Ocean making landfall over the Limpopo River Basin, southern Africa: a historical perspective. *International Journal of Climatology*

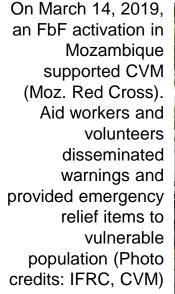


Tropical Cyclones and Floods

- Tropical Cyclones (TCs) making landfall in southern Africa often lead to devastating floods
- In 2019 TCs Idai and Kenneth brought extreme winds and severe flooding, killing more than 1300 people and affecting over 3M people across Mozambique, Madagascar, Malawi and Zimbabwe
- Flooding from TCs include **riverine floods**, flash floods from excess rainfall and storm surge that can combine with tidal waves
- International aid agencies contribute and complement efforts from local governments and agencies to prepare and respond to such natural catastrophes



Satellite image of cyclone Idai on March 11, 2019 over the Mozambique Channel (NASA VIIRS, Suomi NPP)





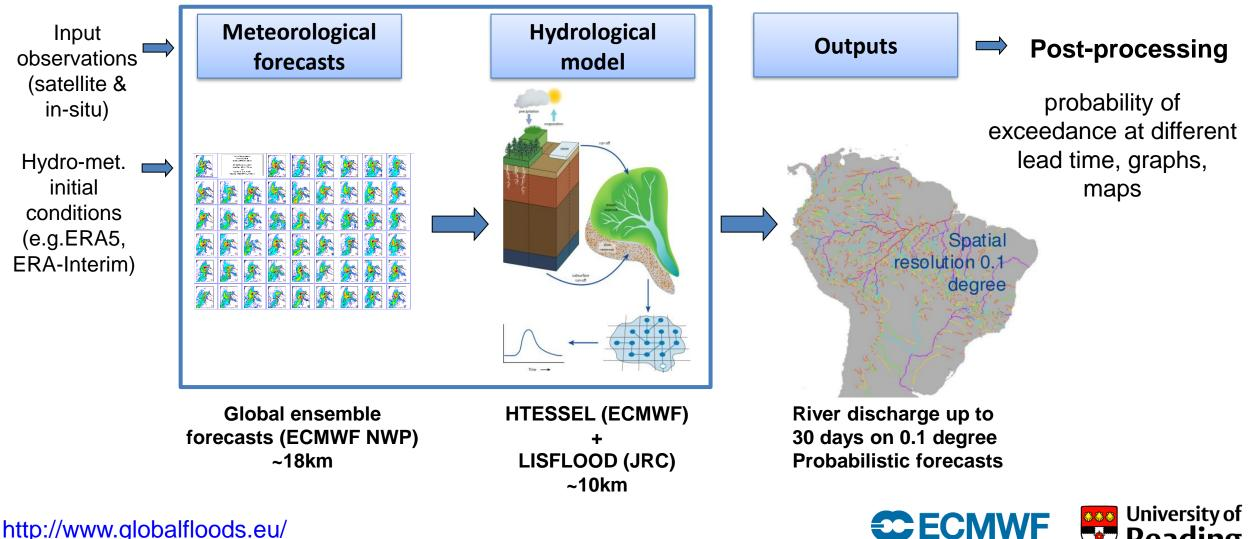
- Appropriate and effective humanitarian action before a disaster can be supported by Forecast-based Financing (FbF) allocating humanitarian cash ahead of extreme events
- FbF is pioneered by the IFRC & Red Cross/Crescent Climate Centre and is used also in case of TCs and floods, with Early-Action Protocols
- For effective FbF, it's important to **understand forecast skill** and to **stratify skill based on meteorological drivers**, e.g. TC-driven floods







GloFAS: how it works



Reading