

Ice-jam floods modeling in frameworks of intelligent system for river monitoring

Krylenko^{a,b,c}*, A. Alabyan^{a,b,c}, V. Zelentsov A.^c, V. Belikov^{b,c},

A. Sazonov^{a,b,c}, I. Pimanov^c, S. Potryasaev^c

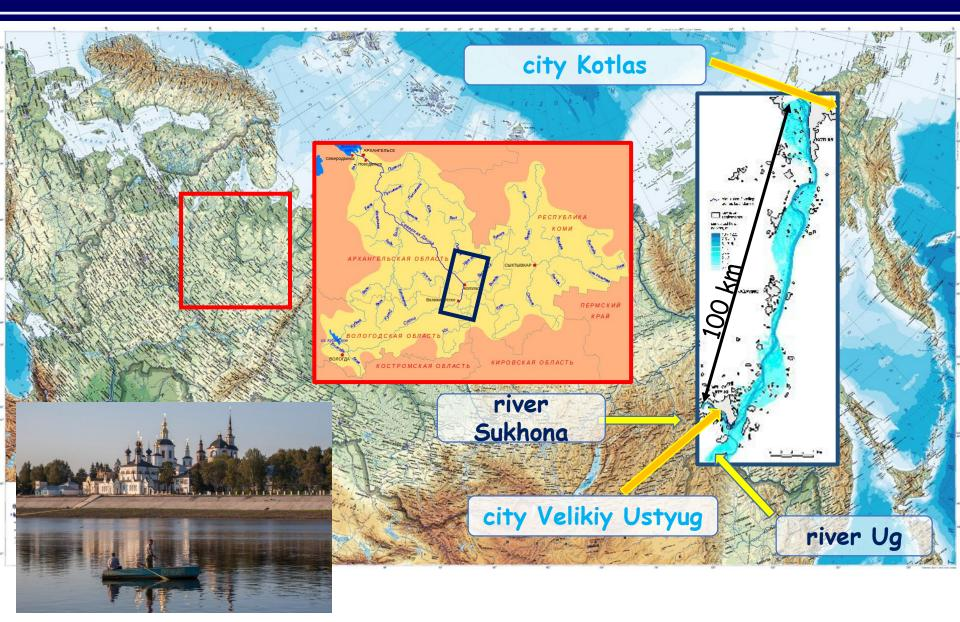
^a Faculty of Geography, Lomonosov Moscow State University

^b Water Problems Institute, Russian Academy of Sciences, Moscow,

^c St. Petersburg Institute for Informatics and Automation, Russian Academy of Sciences,

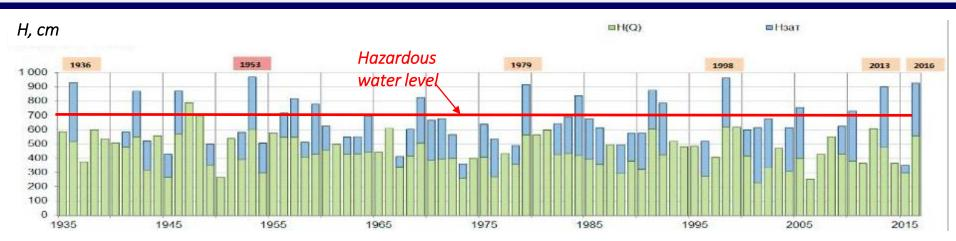
St. Petersburg, Russia

Study area



city Velikiy Ustyug

Motivation



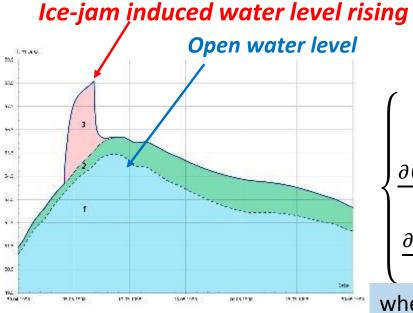
Ice jams formation frequency - 62% Disastrous floods - 1936, 1953, 1979, 1998, 2013, 2016

Velikiy Ustyug is an ancient Russian city founded in 13th century. Nowadays the urban areas have spread from terraces to river floodplains, which, together with the location of the city at the junction of large rivers and the high frequency of ice-jamming, predetermines a high danger of flooding.





Modeling of flooding in the river reaches with ice-jam formation





STREAM_2D and STREAM_2D CUDA two-dimensional model with ice-module (Aleksyuk, Belikov et. al.)

$$\begin{aligned} \frac{\partial h}{\partial t} + \frac{\partial (hu)}{\partial x} + \frac{\partial (hv)}{\partial y} &= 0, \\ \frac{\partial (hu)}{\partial t} + \frac{\partial \left(hu^2 + \frac{1}{2}gh^2\right)}{\partial x} + \frac{\partial (huv)}{\partial y} &= -gh\frac{\partial b'}{\partial x} + \frac{\tau_1^b + \tau_1^i}{\rho} \\ \frac{\partial (hv)}{\partial t} + \frac{\partial (huv)}{\partial x} + \frac{\partial \left(hv^2 + \frac{1}{2}gh^2\right)}{\partial x} &= -gh\frac{\partial b'}{\partial y} + \frac{\tau_2^b + \tau_2^i}{\rho} \end{aligned}$$

where (x, y) and t are the Cartesian coordinates and time;

u(x, y, t), v(x, y, t) depth-averaged fluid velocity components

h(x, y, t) - the flow depth;

 $b' = b + \rho_i H / \rho$, where b denotes the bed level;

ho and ho_i represent water and ice density,

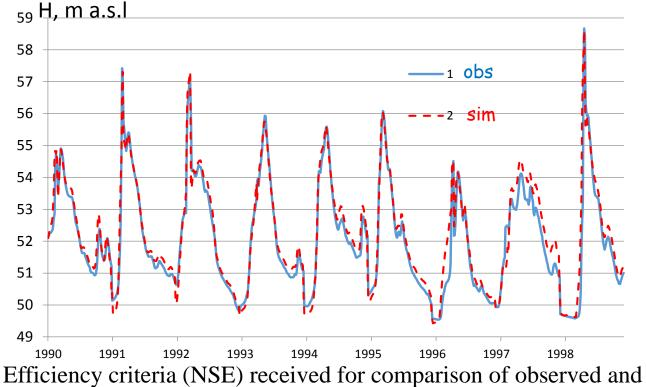
H - ice thickness;

vectors (τ_1^b, τ_2^b) and (τ_1^i, τ_2^i) - the bed and ice surface shear stresses,

g - is the gravitational acceleration.

Hydrodynamic modeling taking into account ice jams

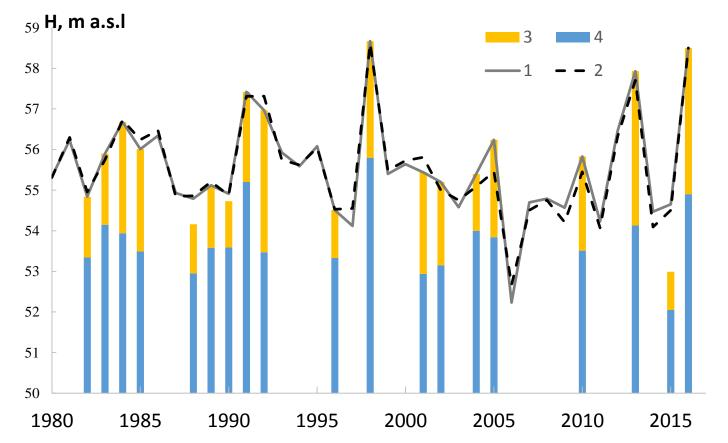
Daily observed (1) and simulated (2) water levels (H) at the gauge Velikiy Ustyug (only periods of each year from April, 1 till June, 30).



Efficiency criteria (NSE) received for comparison of observed and simulated daily water levels at the gauge station Velikiy Ustyug

		Days with ice-	
Period	Years	jams formation	All
Calibration	1980–1998	0.72	0.94
Verification	1999–2016	0.79	0.91

Maximum water levels in the years with ice-jam formation

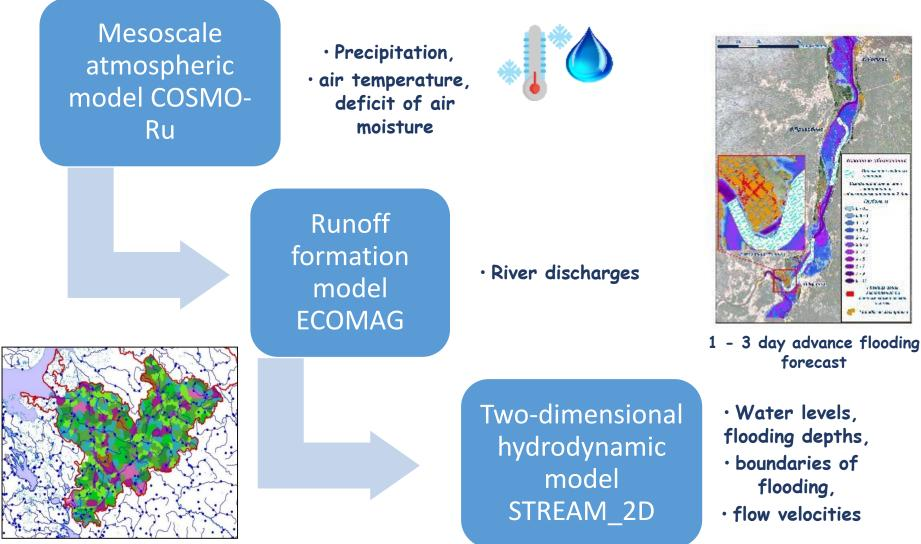


Comparison of maximum year observed (1) and simulated (2) water levels at the gauge Veliky Ustug for the period 1980–2016 years; additional ice-jam induced water level rising (3); open water levels in the years with ice-jam formation (4).

Parameters of ice module, received for different heights of ice-jam induced water level rising near city Velikiy Ustyug

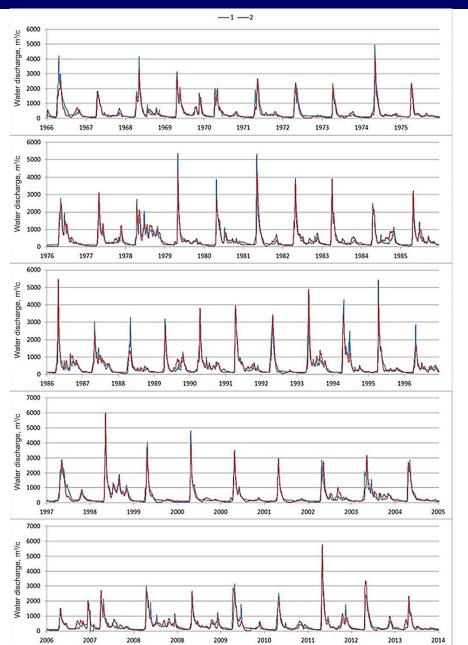
Nº	Type of ice-jam	Ice-jam induced water level rise, m	lce roughness coefficient, n _i	Ice thickness parameter, m
1	Small	<1.5	0.045	1
2	Medium	1.5–2.5	0.045	1.5
3	Congestion	2.5–3.5	0.075	2
4	Catastrophic	>3.5	0.100	2

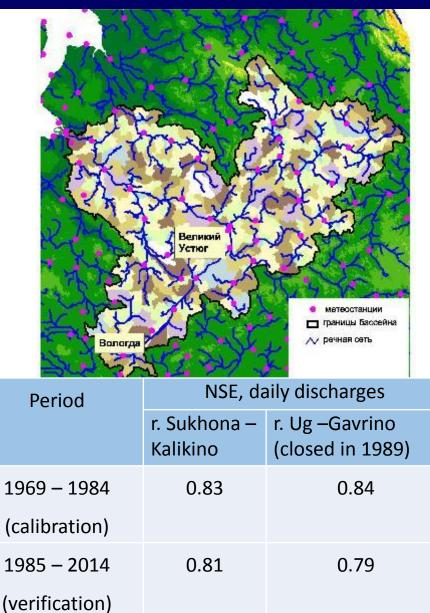
Models chain



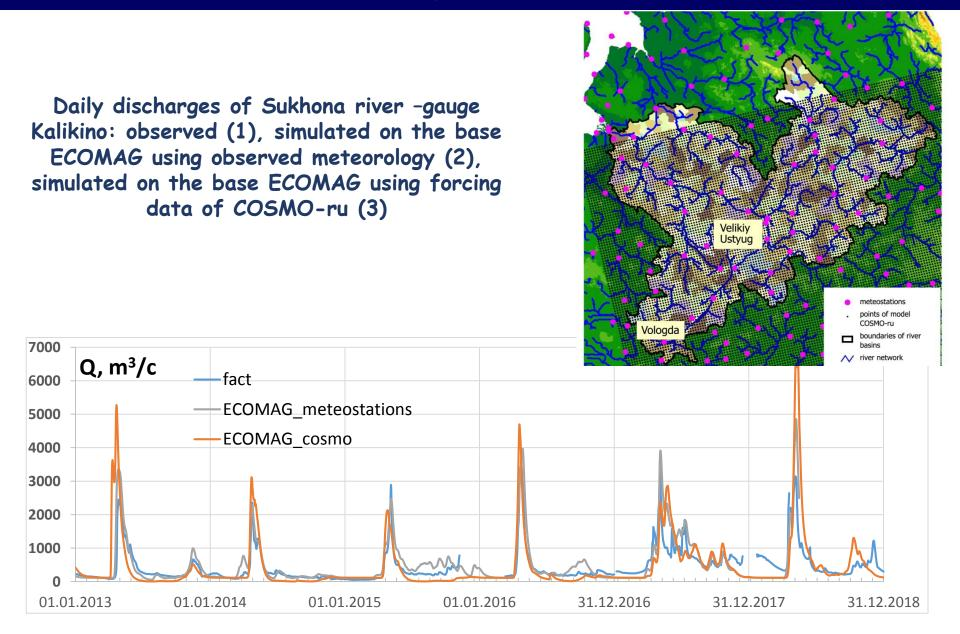
Northern Dvina River basin

Runoff formation modeling using ECOMAG software on the base of observed meteorology

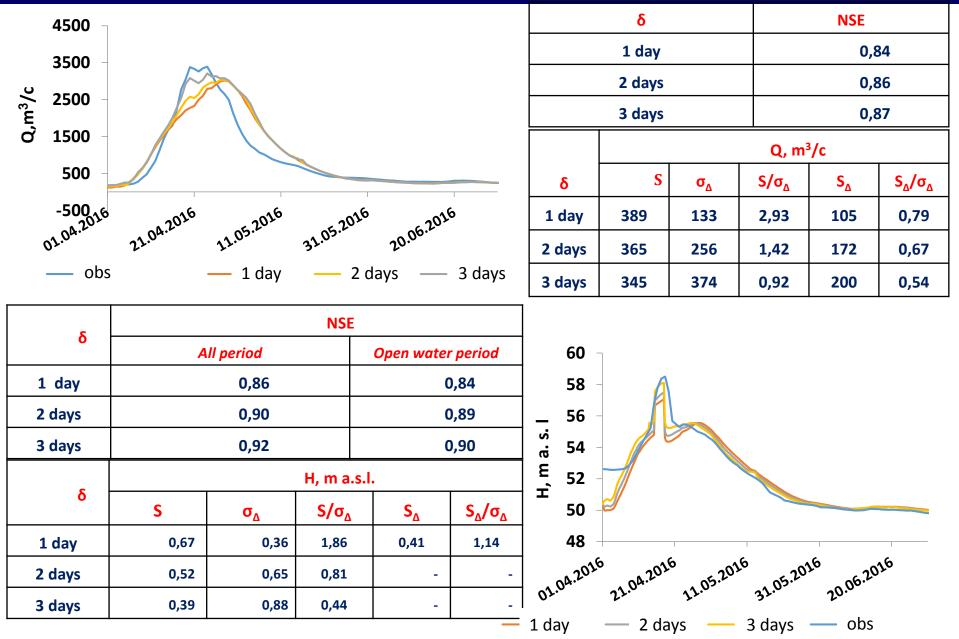




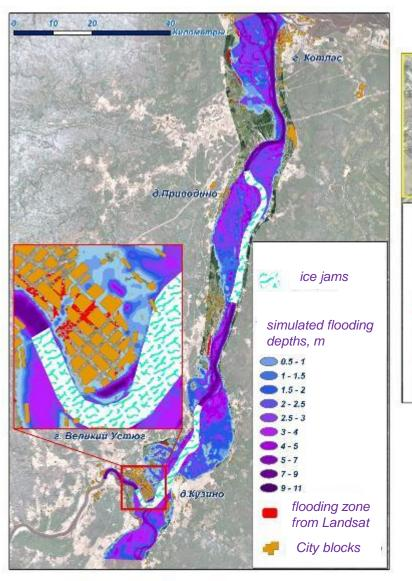
Data of the regional meteorological model COSMO-RU as the base for runoff forecasting in the North river basin



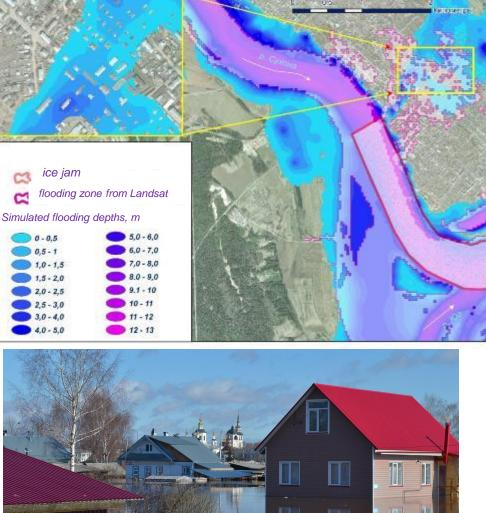
Forecast of discharges and water levels for the flood 2016 with different advance time



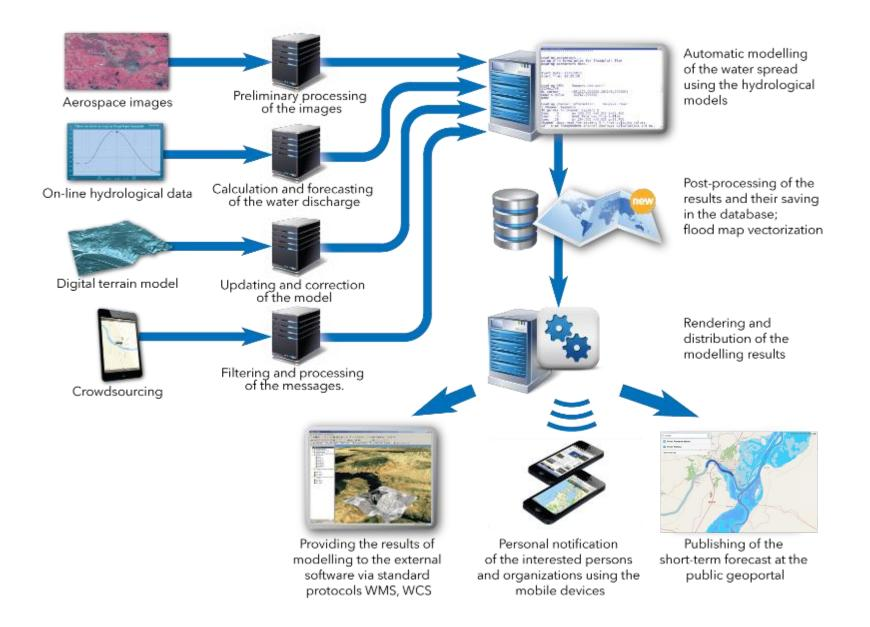
Flooding zone forecast



Maximum flooding in the year 2016



Flood operational forecasting system



In the press

WATER RESOURCES AND THE REGIME OF WATER BODIES

Modeling Ice-Jam Floods in the Frameworks of an Intelligent System for River Monitoring

I. Krylenko^{s, d, c, *}, A. Alabyan^{s, d, c}, A. Aleksyuk^{a, h, c}, V. Belikov^{d, c}, A. Sazonov^{s, d, c}, E. Zavyalova^{s, d}, I. Pimanov^s, S. Potryasaev^s, and V. Zelentsov^{s, **}

*Faculty of Geography, Moscow State University, Moscow, 119991 Russia *Water Problems Institute, Russian Academy of Sciences, Mascow, 119333 Russia *St. Petersburg Institute for Informatics and Automation, Russian Academy of Sciences, St. Petersburg, 199178 Russia *e-mail: krylenko 1@mail.com **e-mail: v.a.zelentsov@gmail.com Received June 5, 2019: revised June 23, 2019; accepted June 23, 2019

Alstract—The article presents the results of adaptation and application of two-dimensional hydrodynamic model STRFAM_2D to reproduce the characteristics of ice_jam-induced Hoods in the vicinity of the city of Velikiy Ustyog (the Northern Dvina river basin, Vologda region, Russia). The additional hydraulic resistance due to ice roughness and the decrease in the flow cross-section area due to ice-caused congestion were taken into account for modeling of ice-jam-induced water level variations. The corresponding model parameters were estimated on the basis of numerical experiments and flood modeling for the period from 1980 to 2016, which includes more than 32 significant cases of ice-jamming. Grouping of model parameters by the height of the ice-jam-induced water level to the application of the developed model in the framework of an intelligent information system of river flowd monitoring.

Revoords: hydrodynamics, river ice, ice-jams, 2D-modeling, flooding, STREAM 2D, Northern Dvina, Velikiy Ustyug DOI: 10.1134/S0097807820030069

IN IRODUCTION

The development of intelligent information systems for monitoring hydrological phenomena is one of the most relevant and promising directions for enhancing both the possibility of flood forecasting, and the awareness of the population allowing the prevention of devastating losses of human lives. Increasingly, mathematical models that are configured to use operational data of hydrometeorological observations, such as Mike Flood Watch [30], Delft FEWS Flood Early Warning Systems [19], are used as the computational core of such systems. The systems such as Flood Early Warning Systems, European Flood Awareness System (EFAS) [29] cover large regions, often containing a number of states. Similar systems being developed in Russia are more local and focused on solving specific practical problems, such as monitor ing and predicting of rain floods in Far East region [13], the propagation of flood waves along large rivers regional problems, particularly important for the Northern regions, is the monitoring of snowmelt floods complicated by ice-jam events. The determination and prediction of the characteristics of ice-jam floods using complex statistical methods and modeling are challenging because of the lack of observation data and the complex nature of ice-jam flowd phenomena [10, 23, 28].

This paper presents the research results related to the development of an intelligent system for monitoring and assessing the state of natural systems (PROSTOR) [4, 31], the vicinities of the city of Velikiy Ustyug, located at the junction of the Sukhona and Yug rivers, giving the origin to the Northern Dvina River (being called there 'the Small Northern Dvina'), were chosen as the key area for testing this system (Fig. 1). The vast valleys of these rivers are among the most vulnerable places in Russia to spring snow-mett floods, and ice-jams often induce inundation of lowlands at the city of Velikiy Ustyug and

ACKNOWLEDGEMENTS

Methods of ice-jam induced floods modeling were developed by the support of the Russian Research Foundation, grant N17-11-01254. The flood dynamic modeling was supported by the Russian Foundation for Basic Research, grant N 17-05-1230. Analysis of the historical floods was performed with the support of Russian Foundation for Basic Research, the grant 18-35-00498mol a.

Thank you for the attention!

