# Early Eocene rapid exhumation in the north Nima area: Insights into the development of



# the Tibetan Plateau

Weiwei Xue<sup>(1)</sup>, Yani Najman<sup>(2)</sup>, Xiumian Hu<sup>(1)</sup>, Cristina Persano<sup>(3)</sup>, Finlay M. Stuart<sup>(4)</sup>, Wei Li<sup>(1)</sup>, Ying Wang<sup>(5)</sup>

<sup>1</sup>School of Earth Sciences and Engineering, Nanjing University, Nanjing, China; <sup>2.</sup> Lancaster Environment Centre, Lancaster University, Lancaster, UK; <sup>3.</sup> School of Geographical and Earth Sciences, College of Science and Engineering, University of Glasgow, Glasgow, Scotland; <sup>4.</sup> Scottish Universities Environmental Research Centre, East Kilbride, Scotland; <sup>5.</sup> State Key Laboratory of Earthquake Dynamics, Institute of Geology, China Earthquake Administration, Beijing, China

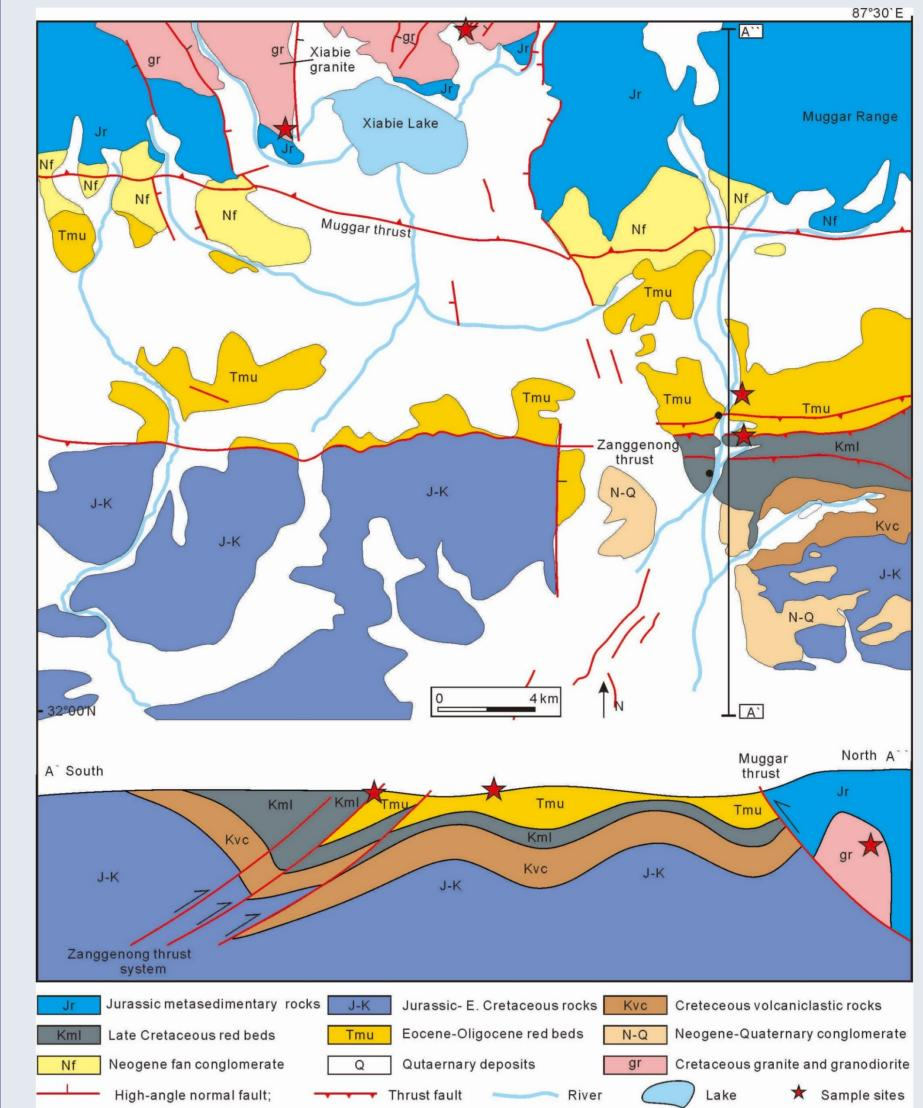
#### 1. Introduction and motivation

The formation and evolution of the Tibetan Plateau is critical to understanding large-scale crustal deformation processes, and how plateau development has influenced global climate. Yet how and when the Tibetan plateau formed remains controversial. Thrust faulting in the central Tibetan Plateau indicates that at least 50% upper shortening occurred before India-Asian collision (Kapp et al., 2007). Using low-temperature thermochronology studies, Rohrmann et al. (2012) proposed that localized plateau growth started in the Late Cretaceous, accelerating in Central Tibet by 45 Ma, and then spreading north and south over 1000 km. This hypothesis is put forward based on thermal histories derived from a relatively limited dataset from samples located in central Tibet, that may not fully capture the plateau's exhumation history (Fig. 1).

Nima area, located within the Bangong-Nujiang suture zone in central Tibet, records a pre-collisional and post-collisional deformational history. Our rationale is to undertake a low temperature thermochronology study on basin conglomerate clasts from a region where source and sink is well tied together, and this can be found in the well-mapped region of Nima area (DeCelles et al., 2007). Thus Nima area is an ideal place to fill in questions and gaps. In this study, we combine zircon U-Pb, apatite (U-Th)/He (AHe) and fission track (AFT) techniques on granite and sandstone clasts in Late Cretaceous to Oligocene conglomerates in the North Nima Basin and Xiabie granite basement in the adjacent thrust fault hanging wall, to elucidate the deformation history of the central Tibet.

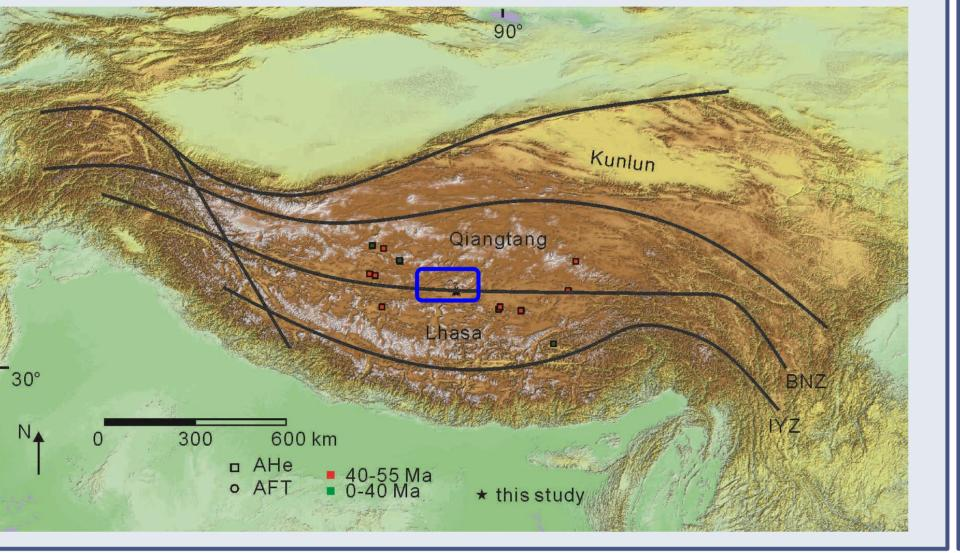
### 2. Geological background

The North Nima region (Fig. 2) contains a sedimentary succession and basement granites that span Jurassic to Cenozoic (Kapp et al. 2007; DeCelles et al. 2007). The Muggar Thrust, which separates the Xiabie granite and Jurassic-Lower Cretaceous marine rocks in the hanging wall from Late Cretaceous to Cenozoic sediments of the Northern Nima Basin in the footwall, is part of a regional system of N-dipping thrust faults that have been named the Shiquanhe-Gaize-Amdo Thrust (SGAT) system along the Banggong-Nujiang suture (Kapp et al., 2007).



Cretaceous-Cenozoic rocks in the North Nima Basin are almost exclusively non-marine including alluvial fan, braided streams, and ephemeral lacustrine environments.

Fig. 1 The distribution of thermochronology data from Rohrmann et al. (2012) and our study area (the blue box shows the location of Nima area) on the Tibetan Plateau



We collected granitoid and sandstone clasts from Late Oligocene Cretaceous to conglomerate beds of the Nima Basin (The depositional age determined by spore and pollen, DeCelles et al., 2007), and Xiabie granite in the hanging of basin-bounding wall Muggar Thrust. We carried out zircon U-Pb, AHe and AFT analysis those on conglomerates clasts and Xiabie granite.

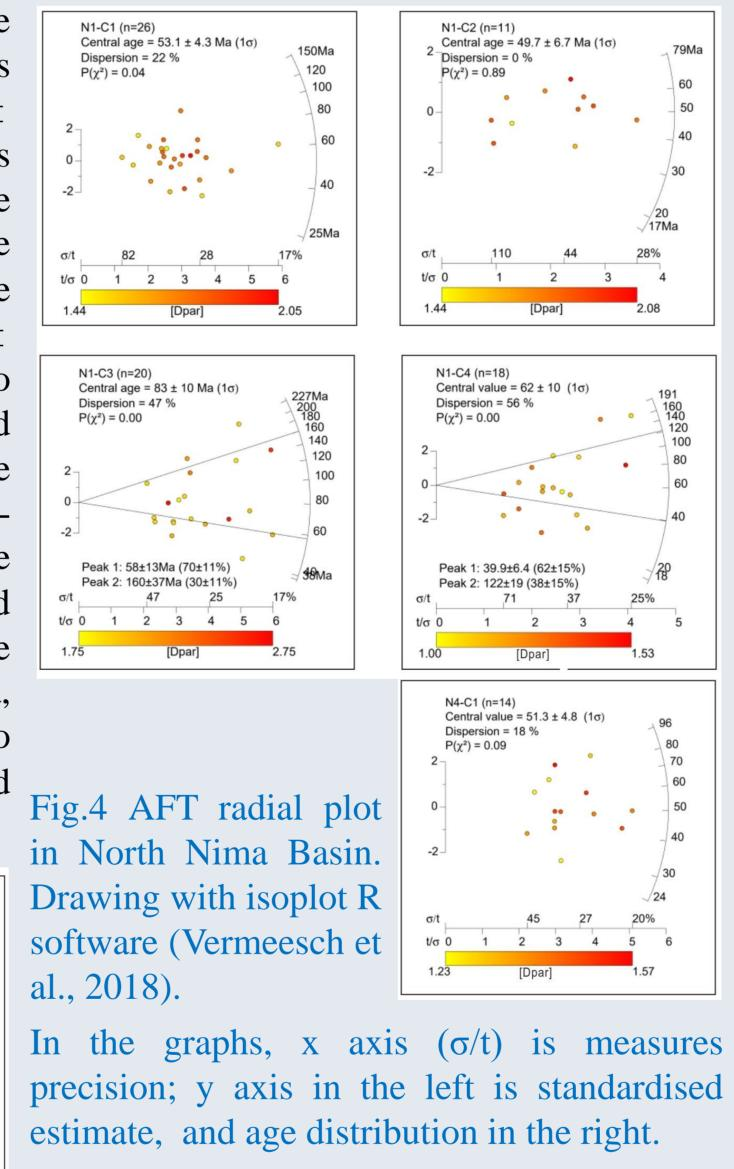
Fig. 2 Geological map of North Nima, modified from Kapp et al. (2007).

### 3. Zircon U-Pb data

Four granitoid conglomerate clasts (N1-C4 to C6, N4-C1) from North Nima Basin yield zircon U-Pb ages of 114.6 - 122.9 Ma, based on weighted average ages of <sup>206</sup>Pb/<sup>238</sup>U (Fig. 3). The Xiabie granite from the hanging wall of the basinbounding Mughar Thrust to the north of North Nima Basin yields zircon U-Pb age of 119  $\pm$  2.2 Ma, similar to Kapp et al., (2007). In addition, southward paleoflow and recycled orogenic provenance indicated the main source area of North Nima Basin is north of the study area in the hanging wall of the Muggar Thrust, consisting of Jurassic argillaceous rocks and Early Cretaceous granites (DeCelles et al., 2007). Thus the granitoid clasts from conglomerate beds are likely derived from the Xiabie pluton, implying a short source to sink distance.

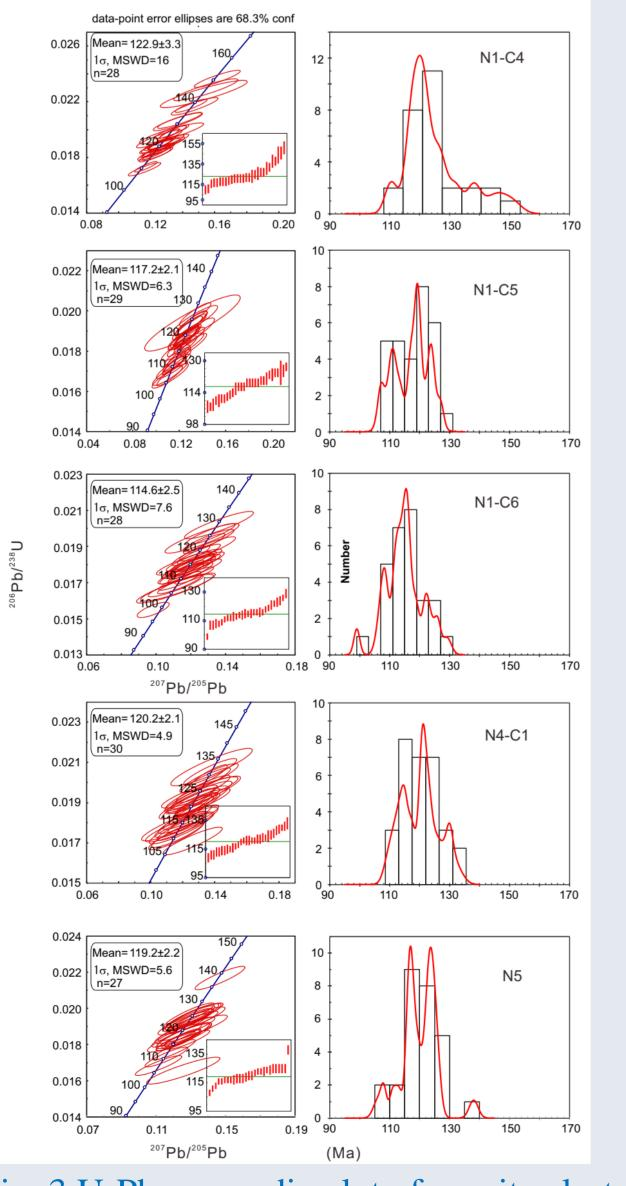
## 4. Apatite Fission track data

Three granitoid clasts from Late Cretaceous conglomerates yield AFT ages ranging from 33.6  $\pm$  3.0 Ma to 77.2  $\pm$ 15.1 Ma. AFT ages of 3 sandstone clasts from Late Cretaceous conglomerates range from 49.7  $\pm$  6.7 Ma to 83  $\pm$  10 Ma. One Oligocene clast from granitoid conglomerates yield an AFT age of 51.3  $\pm$ 4.8 Ma (Fig. 4). D-par range from 1.1 to 2.0 µm. The single grain ages are reported in Figure 4, using radial plots. For the sandstone clasts, which failed the chisquare test (P( $\chi^2$ )<0.05), we divide the distribution into several populations, based on the age cluster. For example, sample N1-C3 has two peaks, one is  $58 \pm 13$ Ma, another is 160  $\pm$  37 Ma, although no significant relationship is observed between D-par and age cluster (Fig. 4). N1-C6 (n=20) V1-C5 (n=9) Central value =  $33.6 \pm 3$  (1 $\sigma$ ) Central value =  $77 \pm 15$  (1c Dispersion = 0 % ispersion = 39 %  $P(\gamma^2) = 0.70$ 1 2 3



# 5. Apatite (U-Th)/He data

Single-grain apatite (U-Th)/He ages were determined from 14 samples (Fig. 5). Six granitoid clasts from Late Cretaceous strata yield uncorrected AHe ages of 16.1 to 46.5 Ma. Three granitoid clasts from Oligocene strata yield uncorrected AHe ages of 13.4-42.9 Ma. Two granites from the Xiabie pluton yield uncorrected AHe ages ranging from 29.6-49.8 Ma (Fig. 5). Three sandstone clasts from Late Cretaceous conglomerates yield uncorrected AHe ages ranging from 8.7-29.1 Ma.



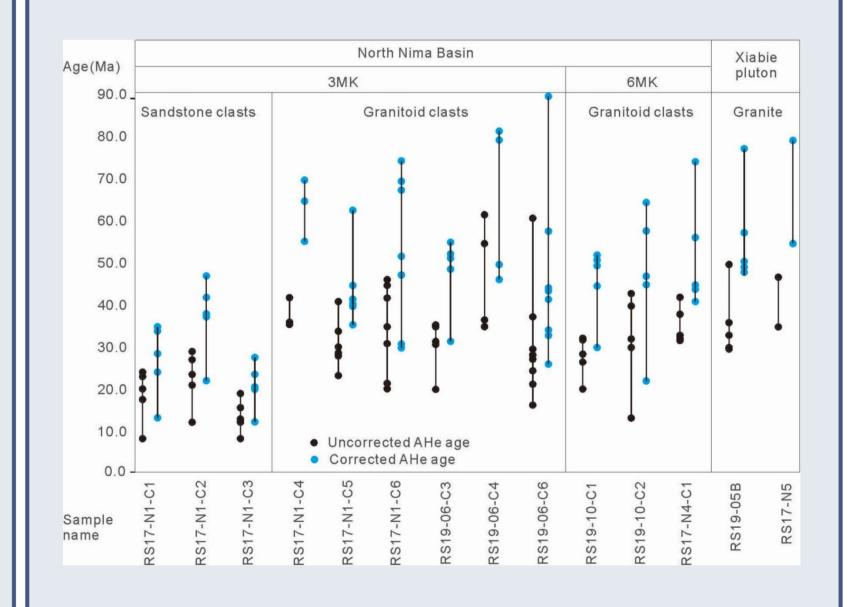



Fig.5 AHe ages distribution in North Nima Basin and Xiabie granite

# 7. Implications

Rohrmann et al. (2012) proposed that regionally extensive plateau growth had occurred by 45 Ma. This is based on a majority of AHe ages being within the range of 55-43 Ma, although it was not documented in the thermal modelling. Our new thermal modelling now provides a robust conclusion on the timing of exhumation, pinpointing it at  $40 \pm 5$  Ma.

Fig. 3 U-Pb concordia plot of granite clasts in North Nima Basin and Xiabie granite



20

Time(Ma)

6. Thermal histories

Fig.6 Cooling history of produced by QTQT software (both AHe and AFT data used ; Gallagher et al., 2012)

The granitoid and sandstone clasts from Late Cretaceous-Oligocene conglomerates reveal similar thermal histories: rapid cooling from  $100 \pm 20^{\circ}$ C to  $30 \pm 10^{\circ}$ C at ~45 Ma (Fig. 6). Assuming a paleo-geothermal gradient of  $25^{\circ}$  C/km the average erosional exhumation rate is 0.025-0.008 mm/yr since the transition to slow cooling at 40 Ma.

#### **Reference:**

- Rohrmann, A et al., 2012, Thermochronologic evidence for plateau formation in central Tibet by 45 Ma, Geology, 40(2), 187-190.
- Kapp, P et al., 2007, Geological records of the Lhasa-Qiangtang and Indo Asian collisions in the Nima area of central Tibet, GSA Bulletin, 119(7-8), 917-933.
- DeCelles, P. G et al., 2007, Late Cretaceous to middle Tertiary basin evolution in the central Tibetan Plateau: Changing environments in response to tectonic partitioning, aridification, and regional elevation gain, GSA Bulletin, 119(5-6), 654-680.
- Vermeesch, P et al., 2018, IsoplotR: A free and open toolbox for geochronology, 9, 1479-1493.
- Gallagher, K et al., 2012, Transdimensional inverse thermal history modeling for quantitative thermochronology, Journal of Geophysical Research (Solid Earth), 117, B02408, 1-16.