









How seasonal forecast can improve the water planning in multipurpose reservoirs: ROAT climate service, a reservoir operation assessment tool Javier Herrero
Eva Contreras
Cristina Aguilar
María J. Polo

Andalusian Institute for Earth System Research. University of Córdoba



FRAMEWORK: H2020 CLARA project







Fondazione Centro Euro-Mediterraneo sui Cambiamenti Climatici (Fondazione CMCC) - Italy



Sveriges Meteorologiska och Hydrologiska Institut (SMHI) - Sweden



Agenzia Regionale per la Prevenzione, l'Ambiente e l'Energia dell'Emilia-Romagna (ARPAE) - Italy



Istituto Superiore per la Protezione e la Ricerca Ambientale



Universidad de Cordoba (UCO) - Spain



Gecosistema Srl



Apertum IT AB



The Climate Data Factory



DCMR Milieudienst Rijnmond - Netherlands



Regione Emilia Romagna



Sistemas Abiertos de Información Geografica S.L. (SAIG) - Spain

Follow Us



@ClaraH2020

Contacts

clara_info@cmcc.it





The CLARA project has received funding from the European Union's Horizon 2020 research and innovation programme under the Grant Agreement No 730482. Climate forecast enabled knowledge services

CLARA







THE GOAL





Develop a new Climate Service for reservoir managers in South Spain using Seasonal Forecast



THE PROCESS





Climate Service

Previous study of VALUE and MARKEABILITY

Reservoir managers

Close contact with end user: COGENERATION

South Spain

Water scarcity and weather unpredictability: REAL CHALLENGE

Seasonal Forecast

Streamflow from SMHI. QUANTILE MAPPING correction based on measurements





THE FACTORS





Climate


Multi-Purpose Reservoir. Need accurate tools for water management efficiency

Service

Reservoir Managers

South Spain

Seasonal Forecast



Enviromental flow


















THE FACTORS





Climate Service

Seasonal forecast of River Discharge (Q) from SMHI with E-HYPE+ECMWF SEAS5.

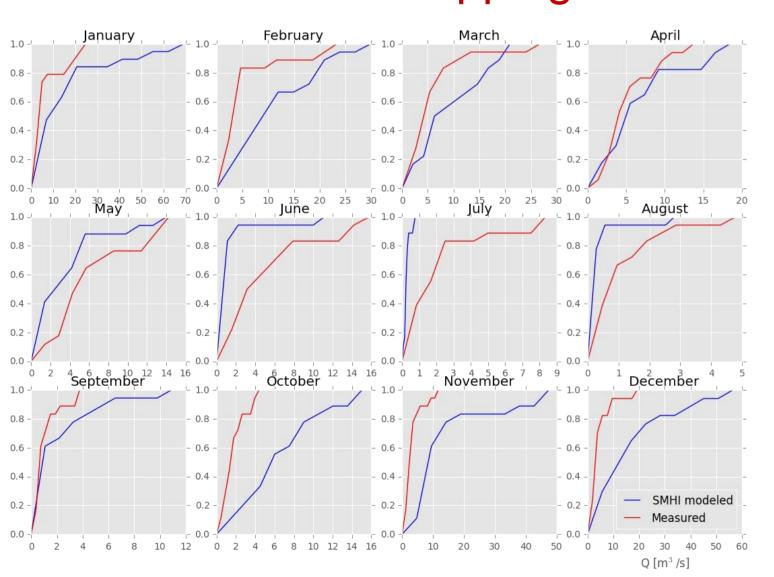
- Results at basin scale
- Needs correction.

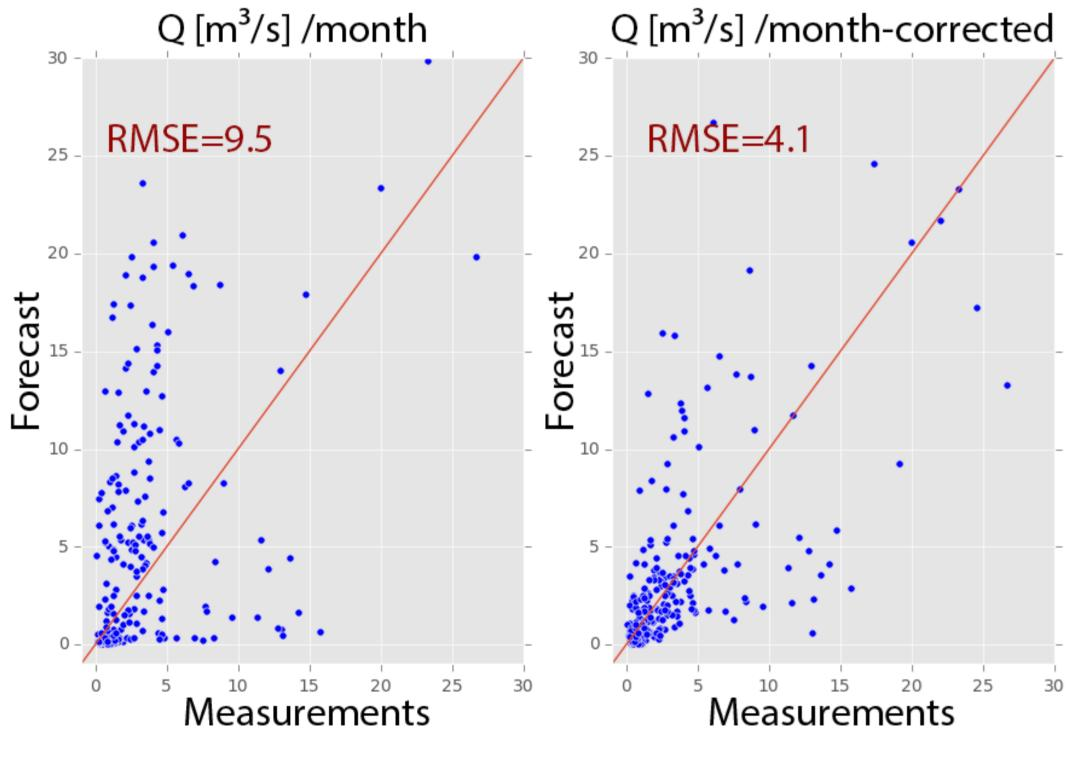
Reservoir Managers

South Spain

Seasonal Forecast

Corrected month by month with Quantile mapping







THE DRAWBACK



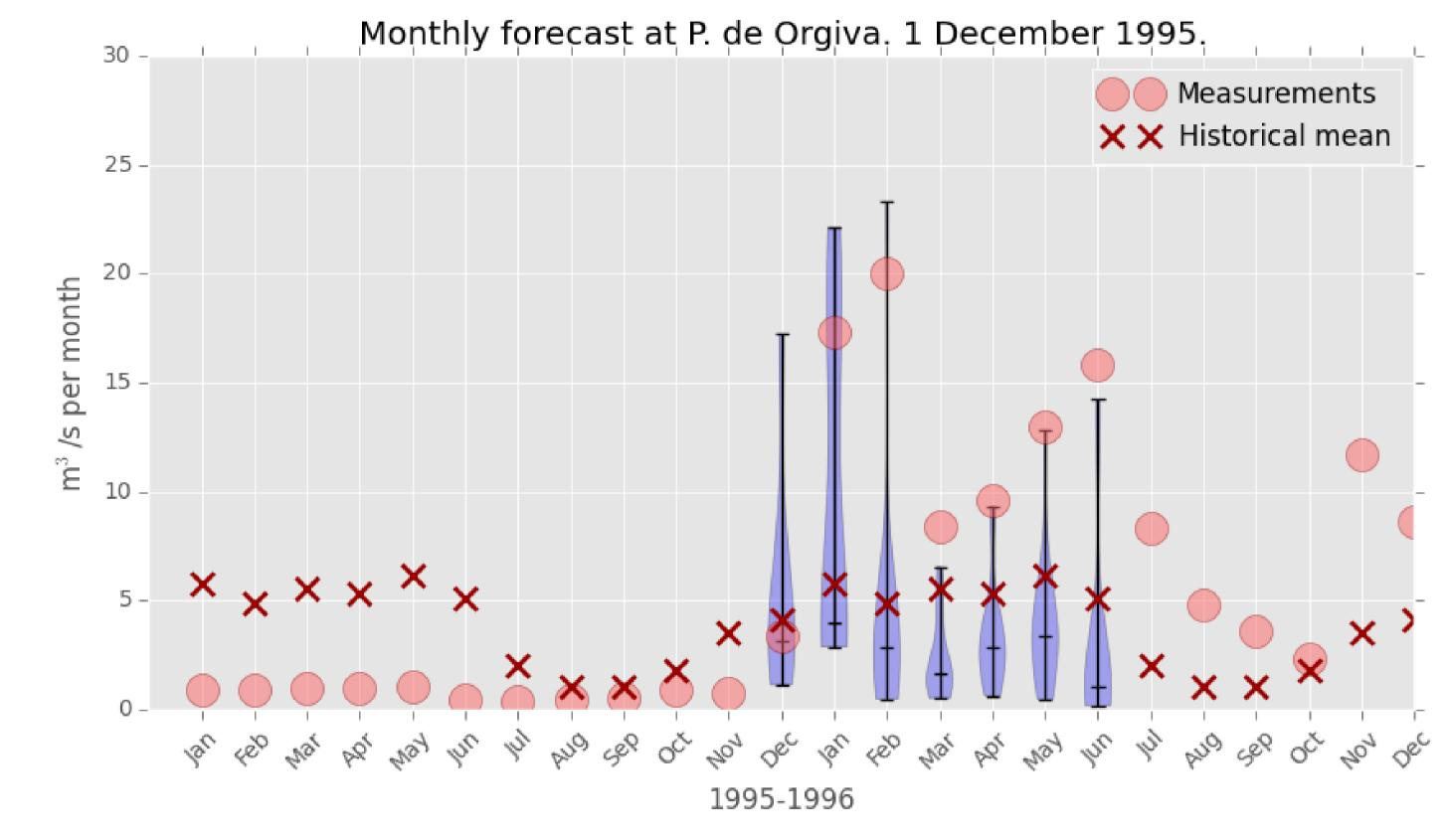


Climate Service Managers have to make decisions with a minimum of reliable information: Wrong decisions cost a lot of money and social pressure.

Reservoir Managers

South Spain

Seasonal Forecast






Seasonal forecast skill not good enough for this area AND this purpose





CONTINGENCY PLAN





Climate

Service

Reservoir Managers

South Spain

Seasonal Forecast

Hydrological modelling and data to offer accurate present water state in the basin



Snow water equivalent – soil moisture – aquifer storage Maps and graphs



Add value in the Service for the user: past and real-time measurements and modelling





CONTINGENCY PLAN





Climate

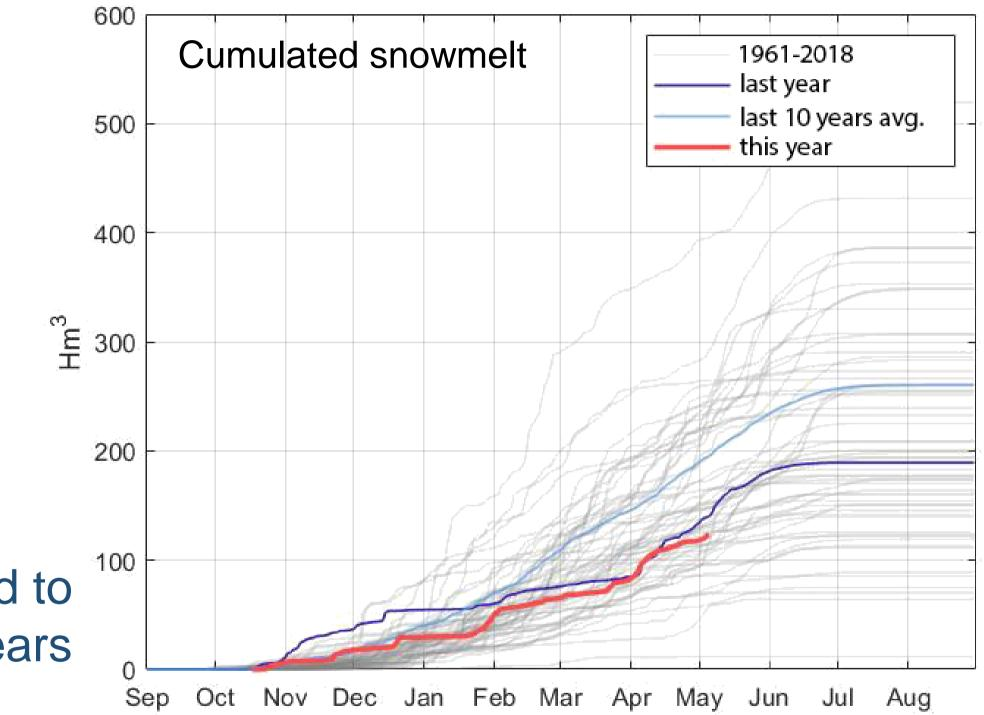
Hydrological modelling and data to offer accurate present water state in the basin

Service

Reservoir Managers

South Spain

Seasonal Forecast



Available water compared to previous years



Add value in the Service for the user: past and real-time measurements and modelling





THE RESULT

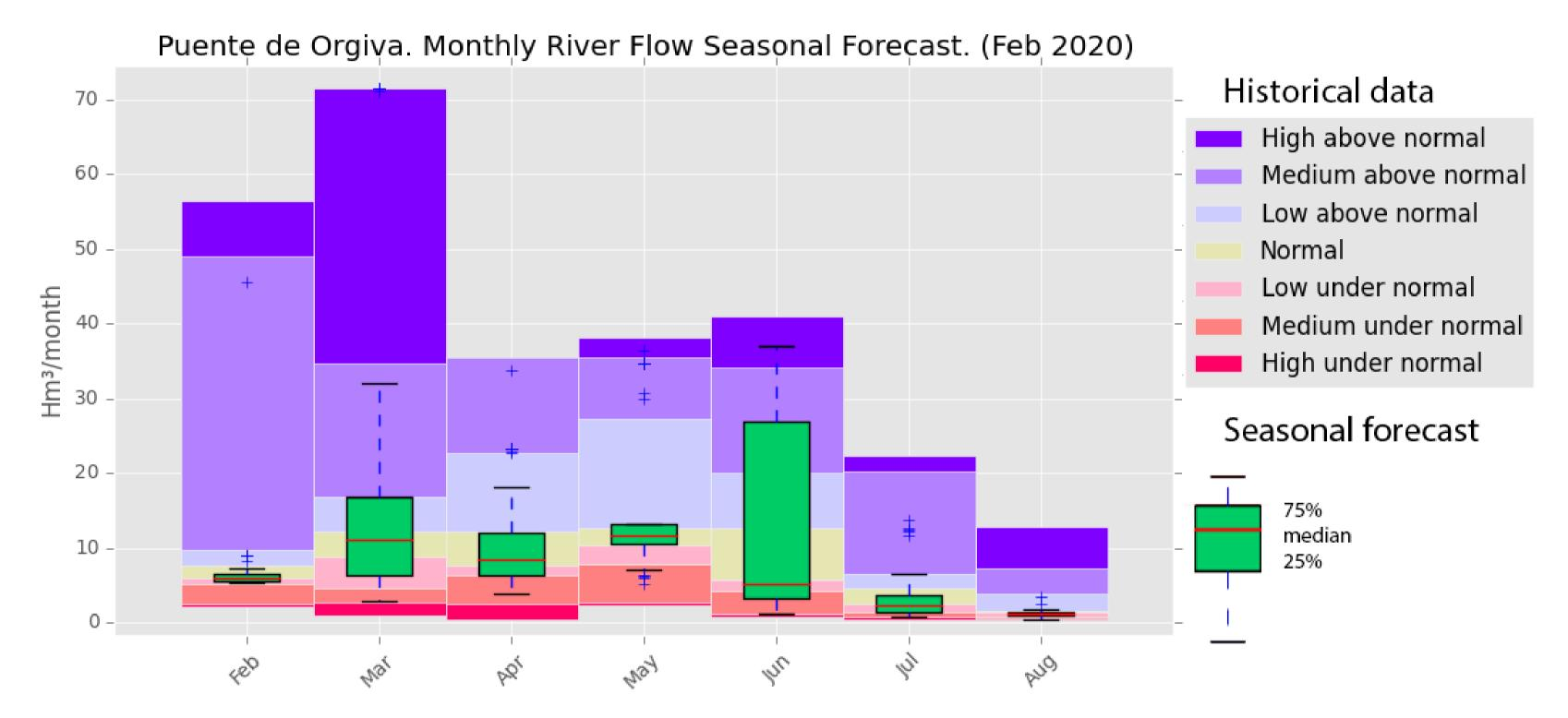




Climate Service

Reservoir Managers

South Spain



Seasonal Forecast

Very positive POTENTIAL VALUE for users, but useless given actual skill. Needs improvement





THE RESULT





Climate

Web app, daily updated and easily scalable

Service

Reservoir Managers

South Spain

Seasonal Forecast

















THANKS FOR READING!

ACKNOWLEDGEMENTS: This research was funded by the European Union's Horizon 2020 research and innovation programme under the Gran Agreement No 730482 in the framework of CLARA Project. Authors are thankful for the support and technical knowledge provided by the Béznar-Rules Reservoir System managers and the hydrological data provided by the Mediterranean Andalusian Basin.

Javier Herrero
Eva Contreras
Cristina Aguilar
María J. Polo

Andalusian Institute for Earth System Research. University of Córdoba

