A database of Black Sea Beaches

Tahsin Görmüş⁽¹⁾, Berna Ayat⁽¹⁾, Burak Aydoğan⁽¹⁾

(1) Yildiz Technical University, Istanbul, Turkey(2) Gebze Technical University, Kocaeli, Turkey

In this study, a database for all the beaches along the Black Sea coastline is created to help the efforts on marine conservation and coastal management. 1553 beaches have been digitized as polygons using satellite images between 2013 and 2016 covering the entire Black Sea coast.

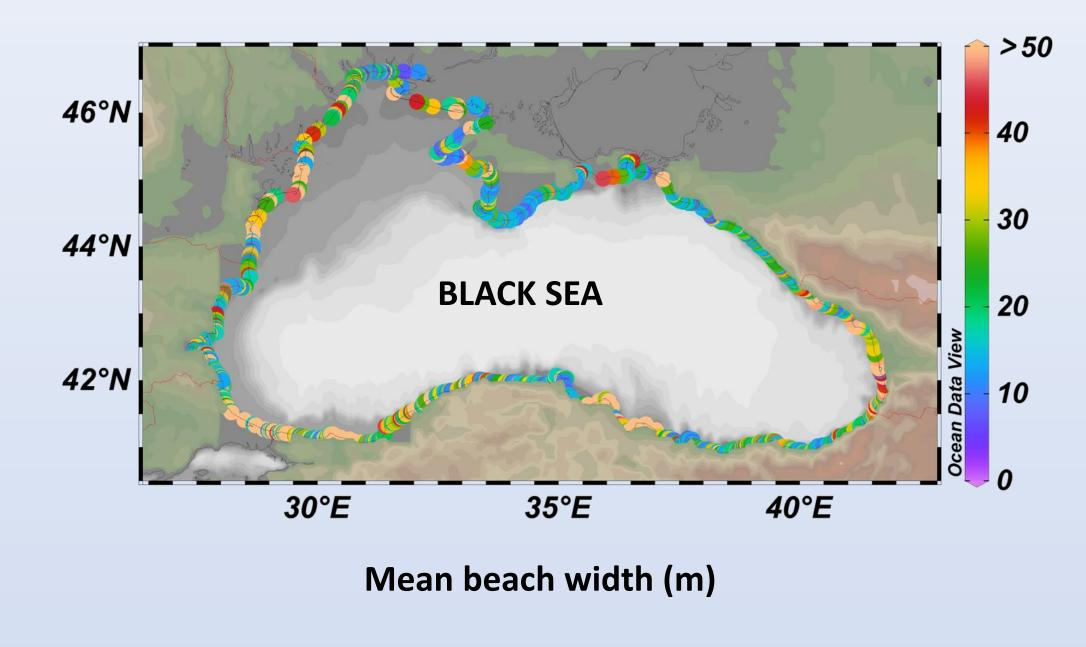
Geometric properties

Results indicated that Black Sea beaches are relatively narrow. Most of them are either experienced erosion or have a vulnerability to erosion. Among all 1553 beaches, only 28 beaches have an average width wider than 100 m. In the basin, the average width of the beaches is 26.04 m, the average beach area is 70384 m² and the total beach shoreline length is 2116 km, which covers 43% of the Black Sea coastline.



Online | 4-8 May 2020

GI4 – Atmosphere and ocean monitoring GI4.1 Open session on atmosphere and ocean monitoring

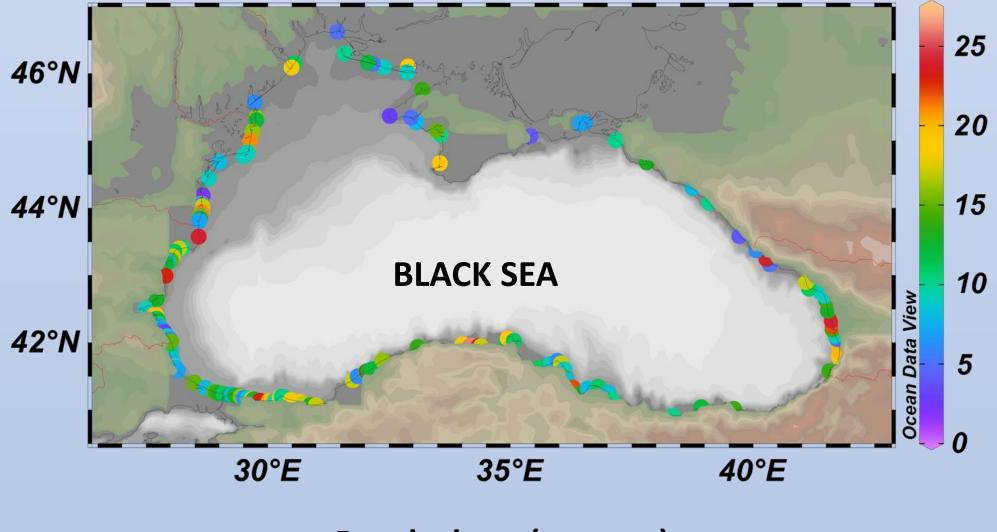


Geometric properties of beaches for riparian countries

 Length	. Total	Mean	

<u>Slope</u>

The mean slope values of the beaches with a maximum width of greater than 100 m are calculated using ASTER DEM v2. Mean slope for these 164 beaches was 12.6 percent.



Beach slope (percent)

Short-term erosion

An additional analysis is performed by creating a different layer for the South-western part of the basin, from two images approximately 5 years-apart. This analysis showed that, even in the short-term, beaches can experience significant area loss reaching up to 50% in a relatively high wave climate such as exists in the South-western

	Mean area (m²)	< 1 km (%)	Mean width (m)	Shoreline length (km)	shoreline length (m)
Turkey	84009	81	31	643	1031
Georgia	154709	42	32	288	3940
Russia	37332	74	20	217	1126
Ukraine	63198	75	20	636	1571
Romania	143976	96	37	173	3451
Bulgaria	27683	84	24	169	803

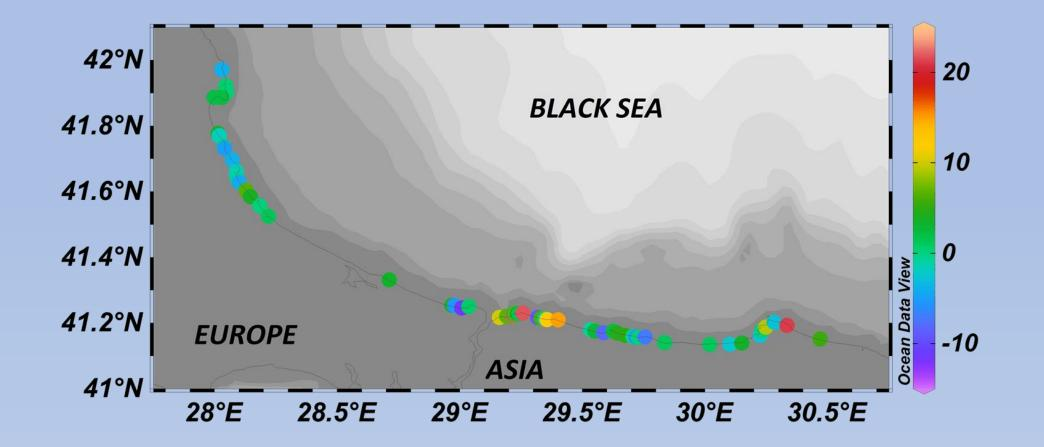
Number of natural features for riparian countries

	Beaches counted and digitized	Estuaries counted and marked	Harbors counted and marked
Turkey	624	324	140 (mostly fisheries)
Georgia	72	108	6
Russia	72	71	24
Ukraine	405	28	30
Romania	50	4 (Danube as 1)	5
Bulgaria	209	39	18

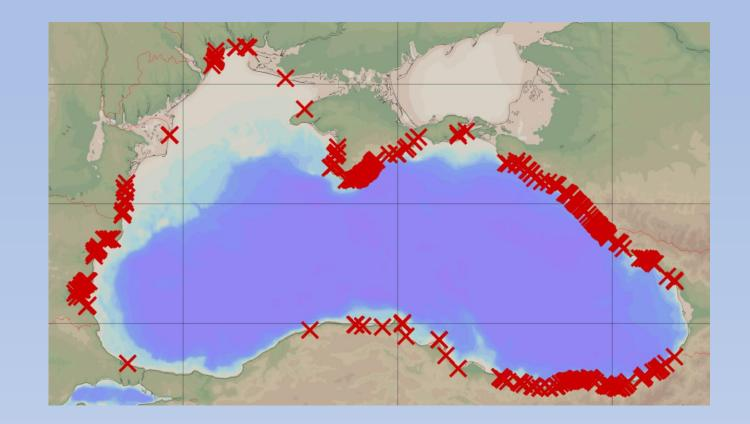
Coastal structures

Nearly half of the Black Sea beaches have no coastal structure; and for the structured beaches, coastal protection is mostly provided with hard structures. 397 groins, 306 revetments and/or seawalls, 233 piers, 111 breakwaters, 58 off-shore breakwaters and 38 jetties are located inside or adjacent to the beach polygons.

part.



Change in mean beach width (m)



Groins along the coastline