Sediment residence time variations in an Alpine river system inferred by uranium isotopes.

Maude Thollon^{1,2}, Anthony Dosseto¹, Samuel Toucanne² and Germain Bayon²

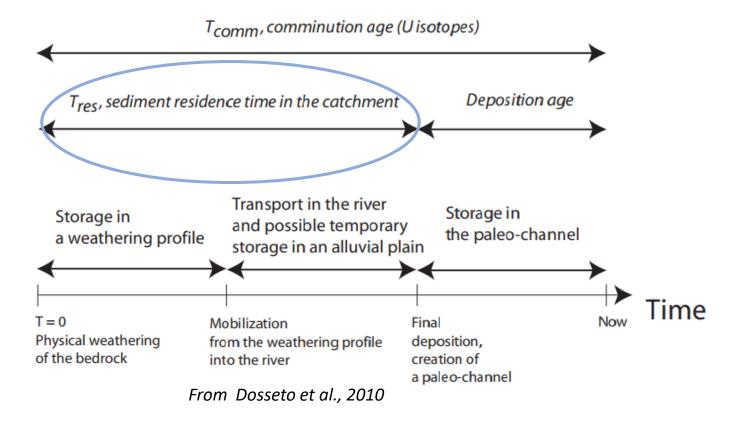
¹ Wollongong Isotope Geochronology Laboratory, School of Earth and Environmental Sciences, University of Wollongong, Wollongong, NSW 2522, Australia

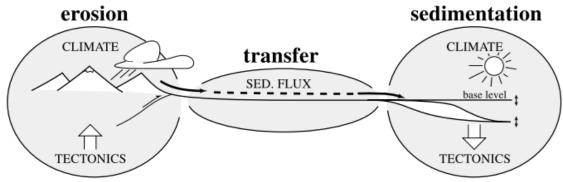
² IFREMER, Marine Geosciences Unit, 29280 Plouzané, France.

Context

- In the context of climate change, it is important to better understand the responses of the processes (e.g. weathering, transfer, deposition) occurring in a source to sink system.
- One of the challenging goals is to quantify the timescale of sedimentary processes such as sediment weathering and transfer. In the last decades the uranium isotope activity ratio, (234U/238U) has been used to estimate sediment residence times (i.e. the time spent by the sediment in the catchment between its formation by weathering and its deposition at the end of the system).
- By studying the spatial ($^{234}U/^{238}U$) variation of an actual catchment it will be possible to understand how the sediment residence time evolves according to different geomorphological parameters (e.g. elevation, slope).
- Later, these results could be applied on sediment cores to acquire a better understanding of the evolution of sediment residence time through past climate variations.

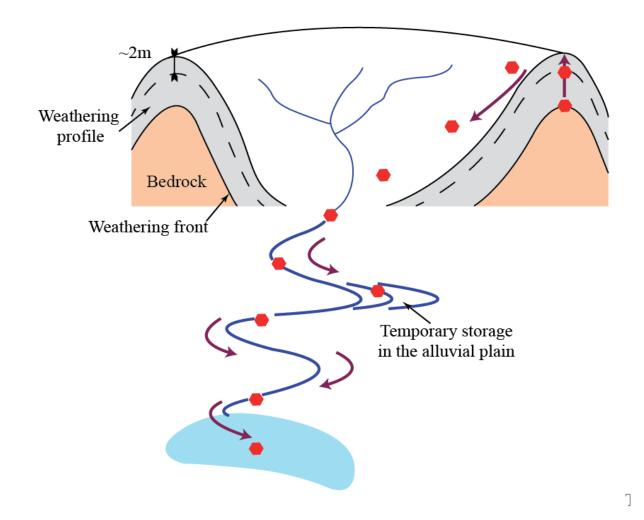
Context

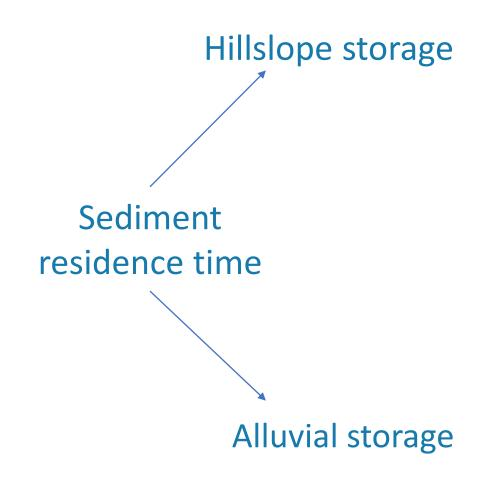




Idealized source to sink system. From Castelltort et Van Den Driessche., 2003.

Sediment residence time





Conceptual representation of sediment (red polygone) transport from the source to the sink in a catchment.

From Dosseto and Schaller, 2016.

Sediment residence time

Calculated with (234U/238U) from DePaolo et al. (2006) equation

$$t_{comm} = -\frac{1}{\lambda_{234}} ln \left[\frac{A_{meas} - (1 - f_{\alpha})}{A_0 - (1 - f_{\alpha})} \right]$$

- t_{comm} is the comminution age (yrs)
- λ_{234} is the ²³⁴U decay constant (yrs)
- A_{meas} is ($^{234}U/^{238}U$) measured
- A_0 is ($^{234}U/^{238}U$) at t=0, in unweathered bedrock
- f_{α} is the recoiled fraction estimated with the specific surface area of the grain

In river sediments:

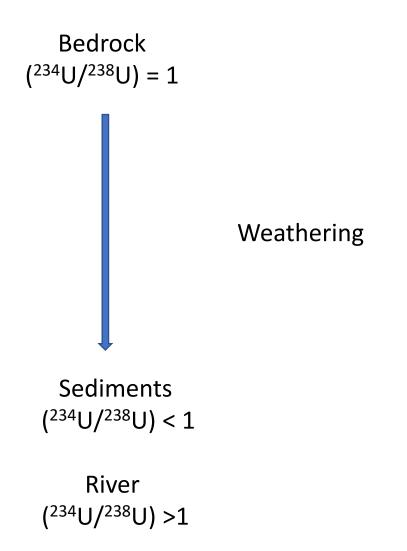
$$t_{comm} = t_{res}$$
 (deposition age = 0)

Estimated from soil thickness

$$estimated \ t_{res} = \frac{denudation \ rate \ (\frac{mm}{yrs})}{soil \ thickness \ (mm)}$$

- denudation rate from Mariotti et al. (2019) on the 50-100 μ m fraction (or 100-250 μ m when not available)
- estimated soil thickness from SoilGrids ((https://www.soilgrids.org)

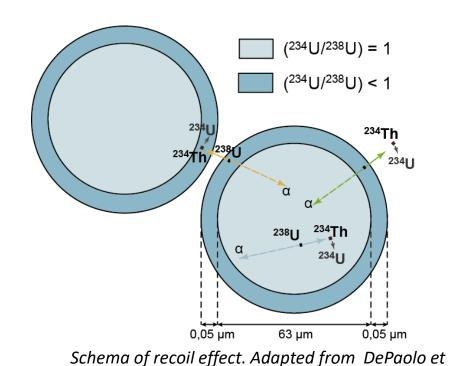
Uranium activity ratio



Chemical fractionation

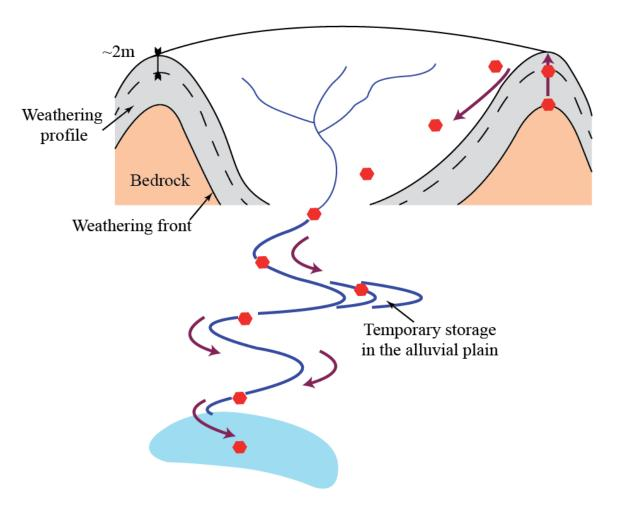
- Preferential leaching of ²³⁴U compared to ²³⁸U
- Preferential oxidation of ²³⁴U compared to ²³⁸U

Recoil effect



al., 2006.

Objectives

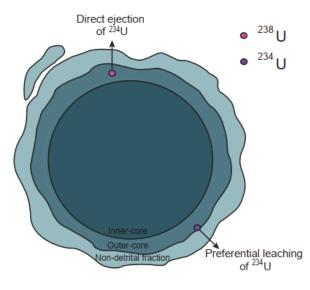


- Quantifying the actual sedimentary residence time
- → better constrain the source to sink system
- Analyzing the sedimentary residence time depending on geomorphologic parameters
- → study the influence of the landscape morphology

Study site Mountainous sedimentary system: sedimentary transfer expected to be rapid 6°E 2°E No fluvial plain: no alluvial storage Elevation (m) 49°N 49°N 7.2°E 7.4°E 6.6°E 6.8°E 7°E 44.4°N 47°N 3000 45°N 44.2°N 44.2°N 43°N 43°N 2000 41°N 44°N 44°N -2°E 2°E 6°E Map of the localisation of the Var catchment (France) on digital elevation model (DEM) background from ETOPO1 Global relief Model 1000 43.8°N 43.8°N (https://www.ngdc.noaa.gov/mgg/global/global.html) Digital elevation model (DEM) of the Var catchment at a resolution of 5m (DEM "RGE ALTI" 7°E 7.4°E 6.6°E 6.8°E 7.2°E produced by the French Institut National de

l'Information Géographique et Forestière)

Methods



(234U/238U) = 1; The "inner-core" of detrital minerals

(²³⁴U/²³⁸U) < 1; The "outer-core" of detrital minerals

(²³⁴U/²³⁸U) > 1 ; Non-detrital matter: surface coatings on detrital minerals or aggregates

The sedimentary grains can be separated in three different parts based on their respective (234 U/ 238 U) activity ratio.

Adapted from Martin el al., 2015.

SIEVING

keep the finest fraction (<63µm)

LEACHING

remove the non detrital matter (protocol from Francke et al., 2018)

DIGESTION

put the sediment sample into solution

U ELUTION

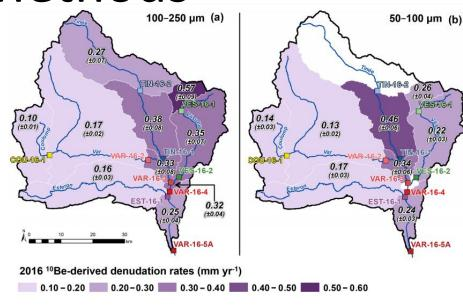
isolate the U fraction from the matrix

U ISOTOPES ANALYSIS by MC-ICP-MS

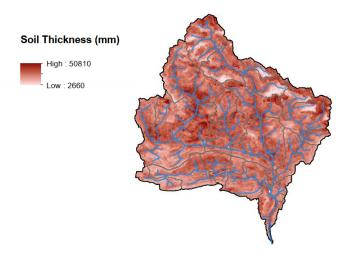
BET analyses

Measurement of the specific surface area

Methods

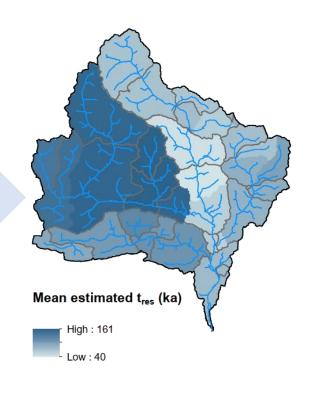


Denudation rate inside the Var cachment on two sediments size fractions (Mariotti et al., 2019)

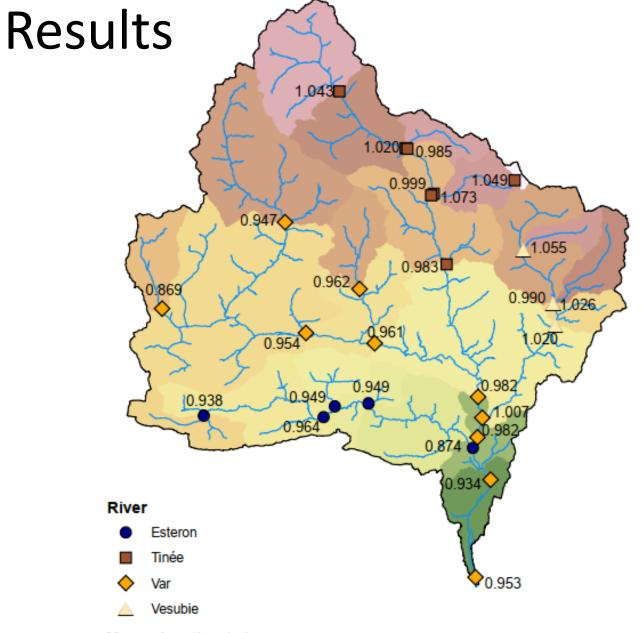


 $estimated \ t_{res} = \frac{denudation \ rate \ (\frac{mm}{yrs})}{soil \ thickness \ (mm)}$

Soil thickness data processes for each mean, maximum and minimum values for each subcatchment



Exemple of the mean estimated residence time (ka) calculated for each subcatchment



- High (²³⁴U/²³⁸U) values for Esteron and Tinée river sediments
- Low (²³⁴U/²³⁸U) values for Var and Vesubie river sediments

Mean elevation (m)

High: 2468,25 Low: 282,089

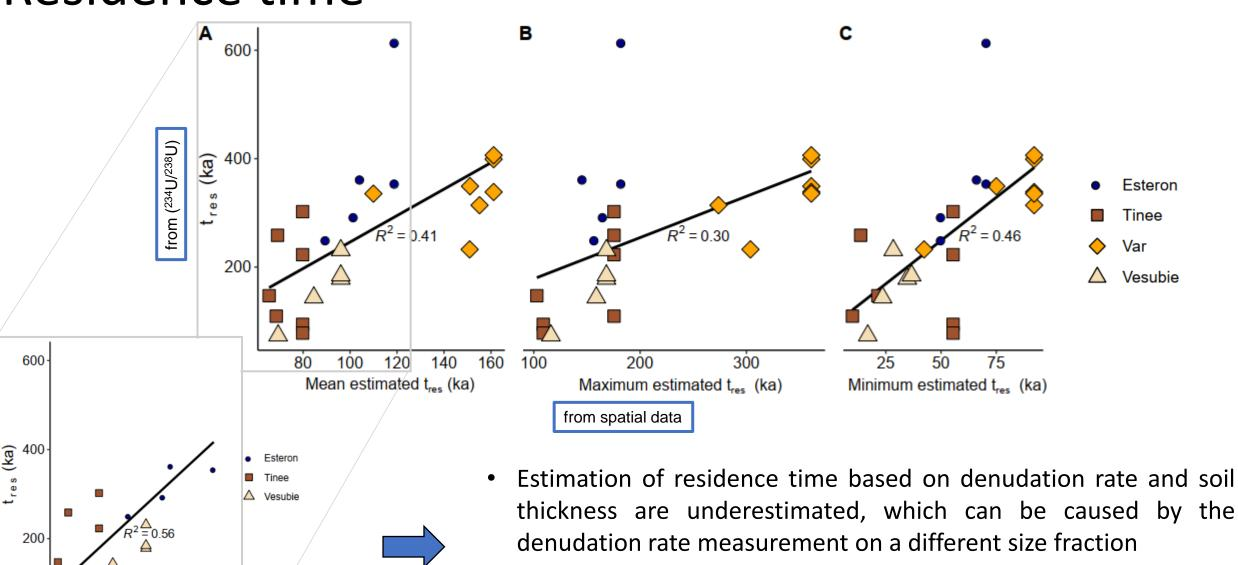
11

Residence time

100

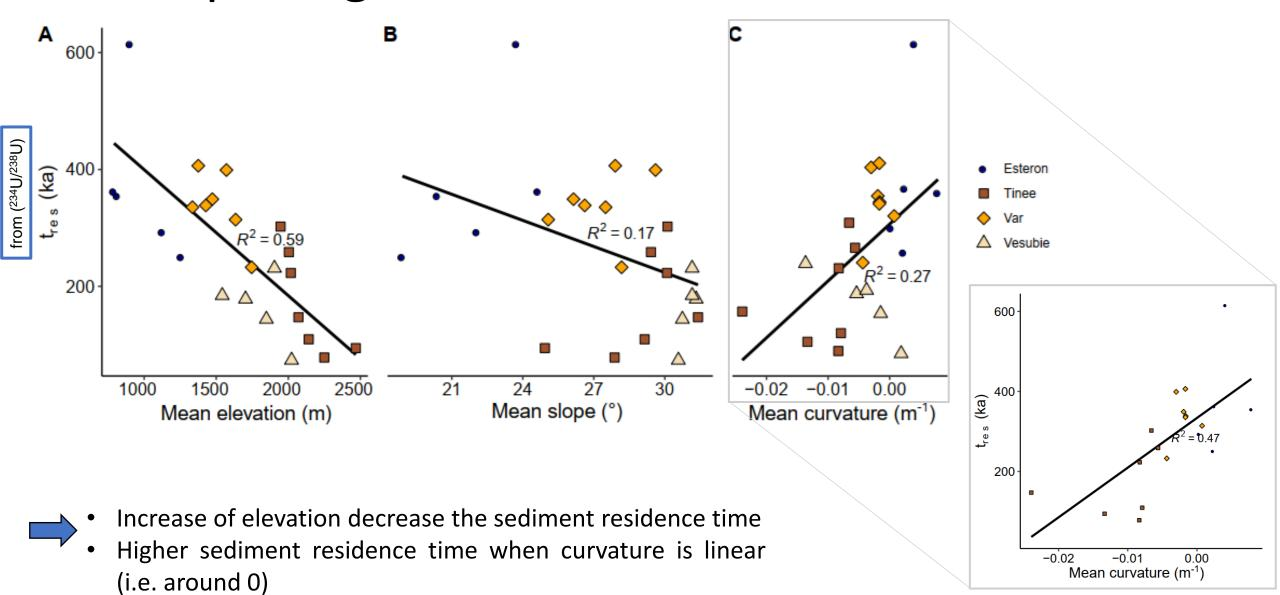
Mean estimated tres (ka)

120



- Var sediments mean estimated residence time might be
- disturbed by the presence of alluvial cover which have not been considered in the soil thickness estimation.

Geomorphological variations

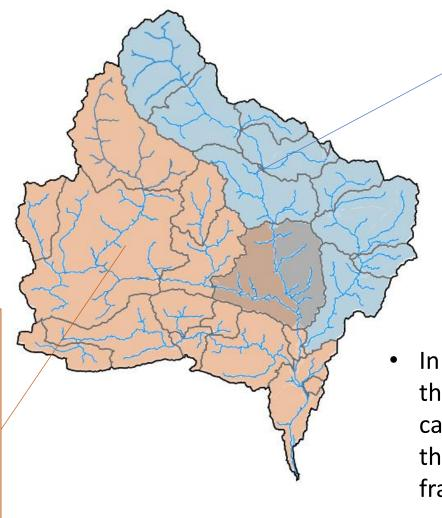


Conclusion

Transport-limited area Low relief Low slope Linear-curvature

 $(^{234}U/^{238}U) < 1$

High sediment residence time



Weathering-limited area High relief High slope

Non linear-curvature

 $(^{234}U/^{238}U) \ge 1$

Low sediment residence time

• In low elevation area, the soil is generally thicker leading to an increase of the storage capacity. Thus, the sediment will stay longer in the source to sink system leading to a higher fractionation between ²³⁴U and ²³⁸U

• In mountainous region, the denudation rate is high leading to thin soil thickness. Thus, the sediment will be exported quickly out of the source to sink system leading to (234U/238U) close to 1.

Perspective

- Studying (²³⁴U/²³⁸U) in core sediments samples to measure past sediment residence time variations.
- Linked the past sediment residence time variations with a source tracer (e.g. Nd isotopes) to identify if the U variations are caused by a sediment source change or if it is due to a past geomorphological variations. It could provide information on paleo-weathering as the soil thickness is the balance between soil production and soil denudation.

Sediment residence time could be used to reconstruct paleo-geomorphological variations and linked it with the past climatic variations



References

- Castelltort, S. and Van Den Driessche, J., 2003. How plausible are high-frequency sediment supply-driven cycles in the stratigraphic record?. *Sedimentary Geology*, 157(1-2), pp.3-13.
- Dosseto, A. and Schaller, M., 2016. The erosion response to Quaternary climate change quantified using uranium isotopes and in situ-produced cosmogenic nuclides. *Earth-Science Reviews*, *155*, pp.60-81.
- Martin, A.N., Dosseto, A. and Kinsley, L.P., 2015. Evaluating the removal of non-detrital matter from soils and sediment using uranium isotopes. *Chemical Geology*, 396, pp.124-133.
- Mariotti, A., Blard, P.H., Charreau, J., Petit, C., Molliex, S. and ASTER Team, 2019. Denudation systematics inferred from in situ cosmogenic 10 Be concentrations in fine (50–100 μm) and medium (100–250 μm) sediments of the Var River basin, southern French Alps. *Earth Surface Dynamics*, 7(4), pp.1059-1074.