Preliminary Study on Multi-dimensional and Multi-scale Gravity and Magnetic Data Fusion Scheme



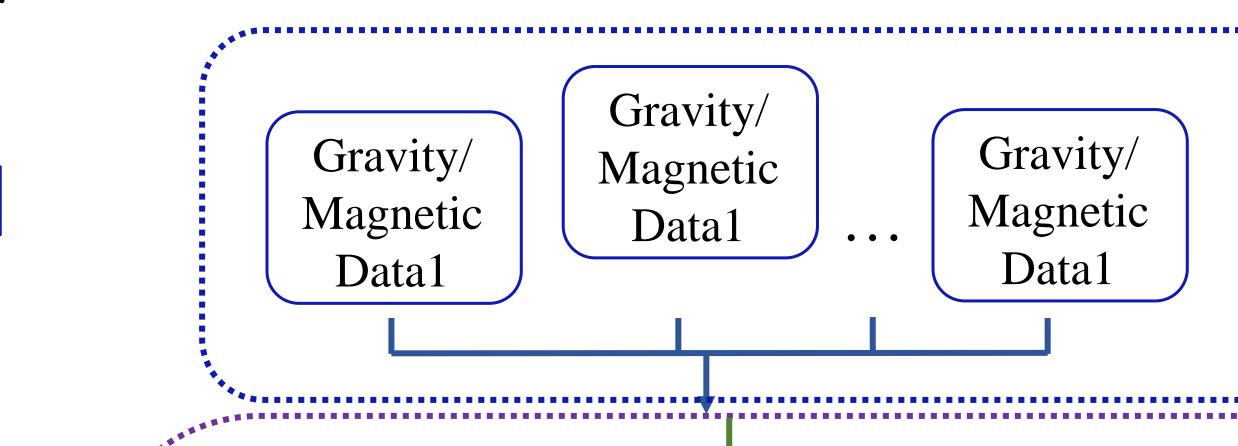
Xiaolin Ji¹, Wanyin Wang¹, Fuxiang Liu¹, Min Yang^{1,2}, Shengqing Xiong³, Jie Ma¹ 1 Chang'an University, Institute of Gravity and Magnetic Technology, School of Geology Engineering and Geomatics, Xi'an, Shaanxi, CN 2 Memorial University of Newfoundland, Earth Sciences, St. John's, Canada (miny@mun.ca) 3 China Aero Geophysical Survey & Remote Sensing Center for Natural Resources, Beijing, CN



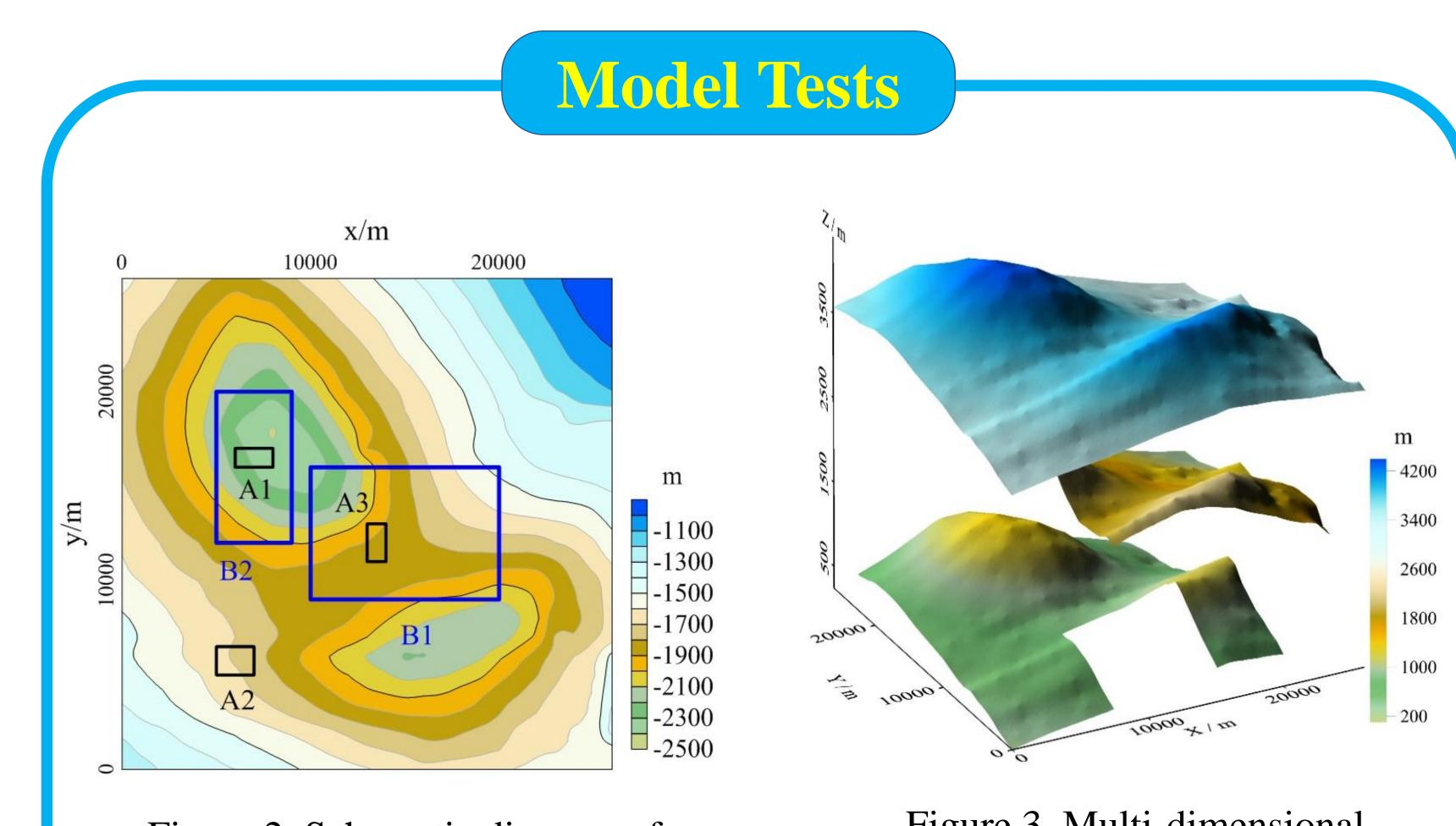
Gravity and magnetic prospecting is widely used in solving geology problems because of theirs advantages, such as efficient and economy, green and environment-friendly, widely coverage and strong horizontal resolution. In order to well study in the geology problems, comprehensive use of the different scales (different scales data) and different dimensions (satellite data, aeronautical data, ground data, ocean data, well data, etc.) gravity and magnetic data which were observed in different periods. However, the study of the multi-dimensional and multi-scale gravity and magnetic data comprehensive use is still stay in the exploration stage. In this paper, we did research on the key technique of fusion with the potential field data (gravity and magnetic data) : how to fuse the different scales and different dimensions field data into a unified reference and a same location. Based on this research we propose a fusion scheme of multi-dimensional and multi-scale gravity and magnetic data.

Method

In order to realize the fusion of the multi-dimensional and multi-scale gravity or magnetic anomaly data, we need to solve the three problems, the unify of the different dimensions, the different scales and the background field. We formulated the technical workflow of the fusion scheme(Figure 1) that we proposed.



Input



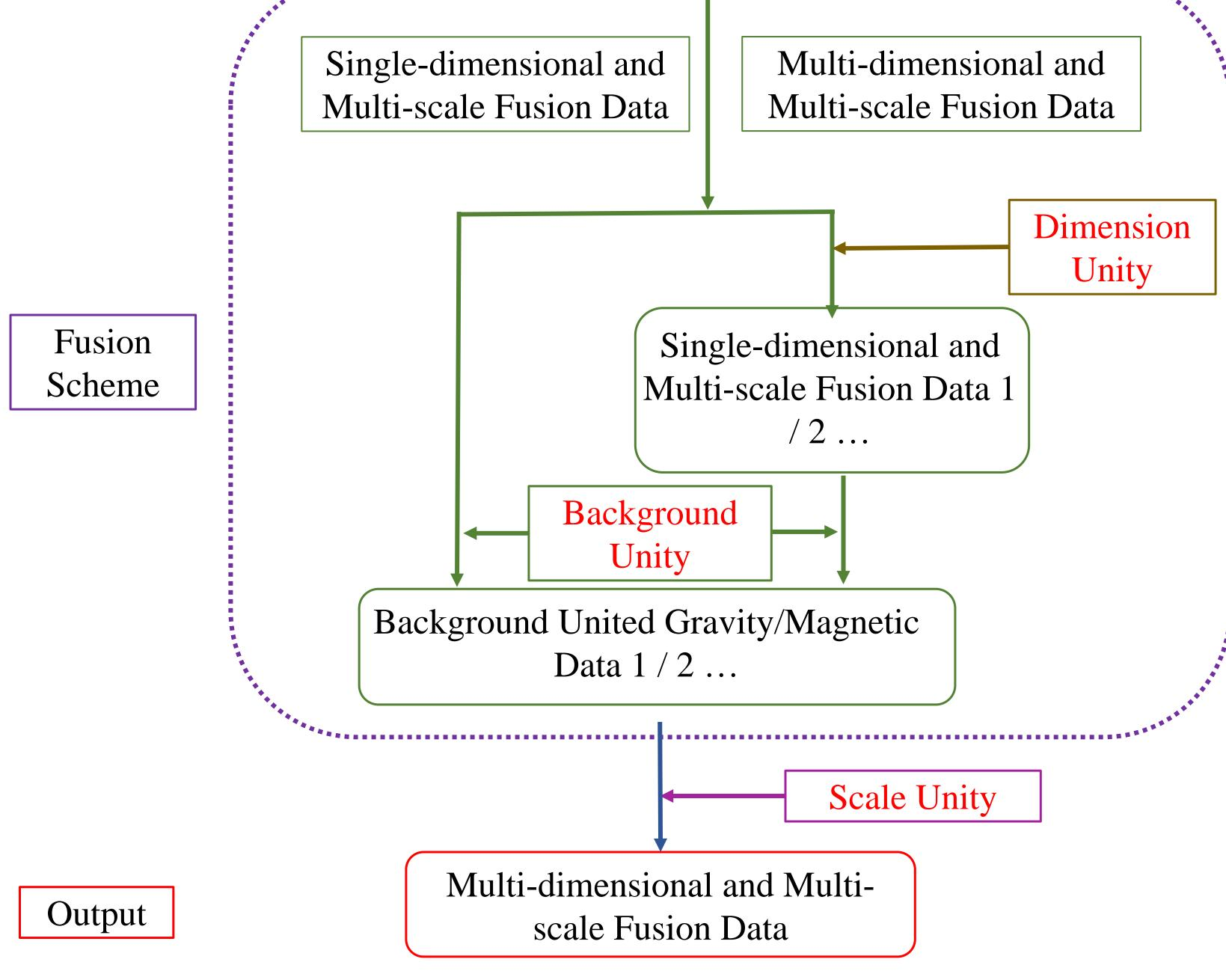


Figure 2. Schematic diagram of model location

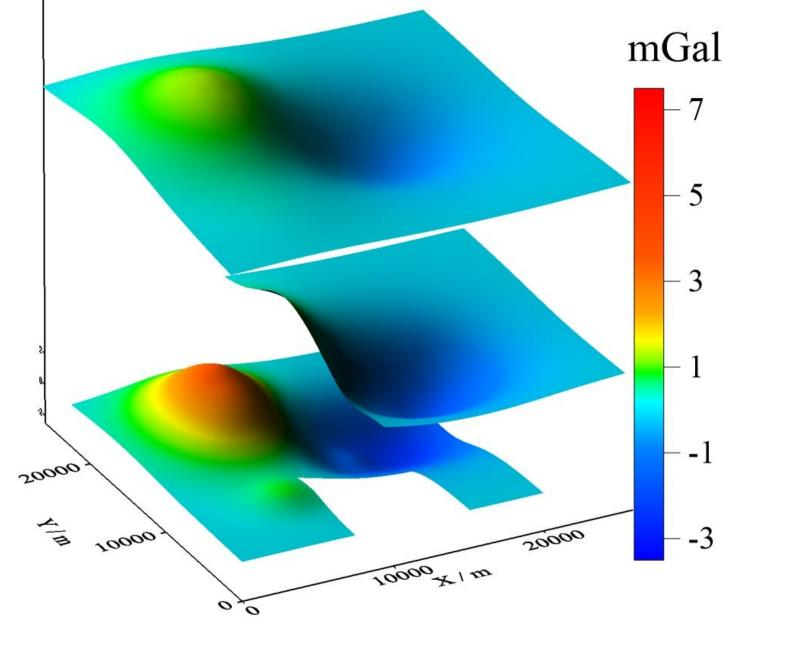


Figure 4. Gravity anomalies on the observation surface

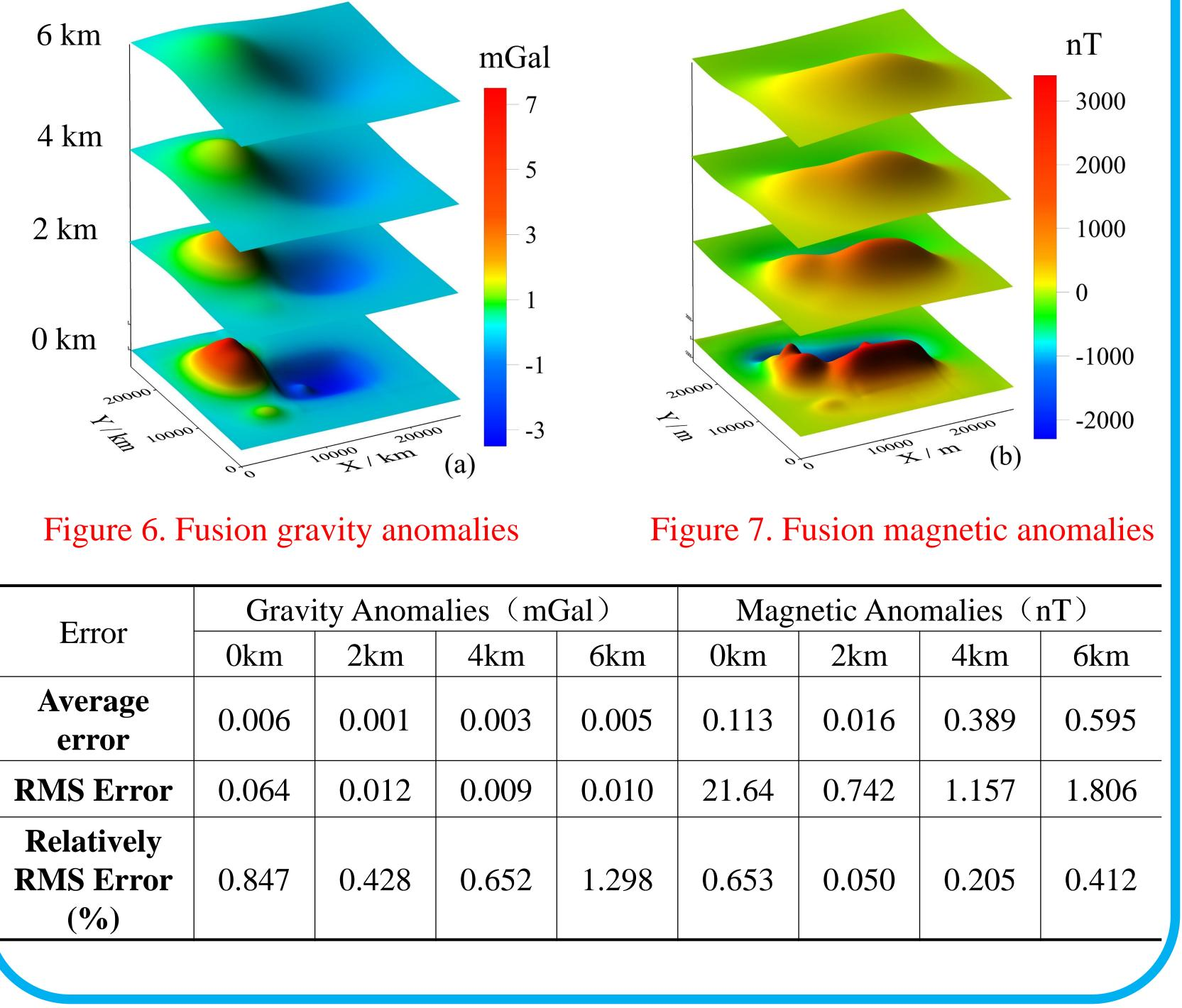


Figure 3. Multi-dimensional observation surface

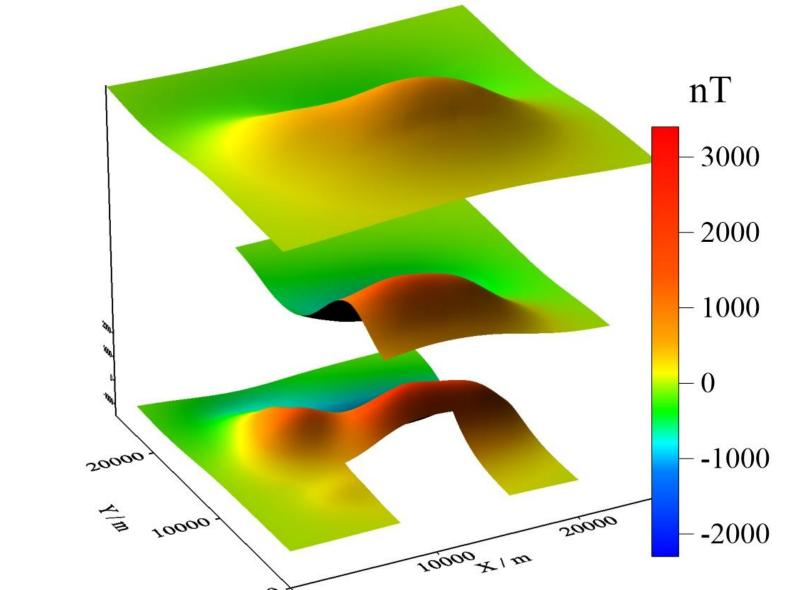


Figure 5. Magnetic anomalies on the observation surface

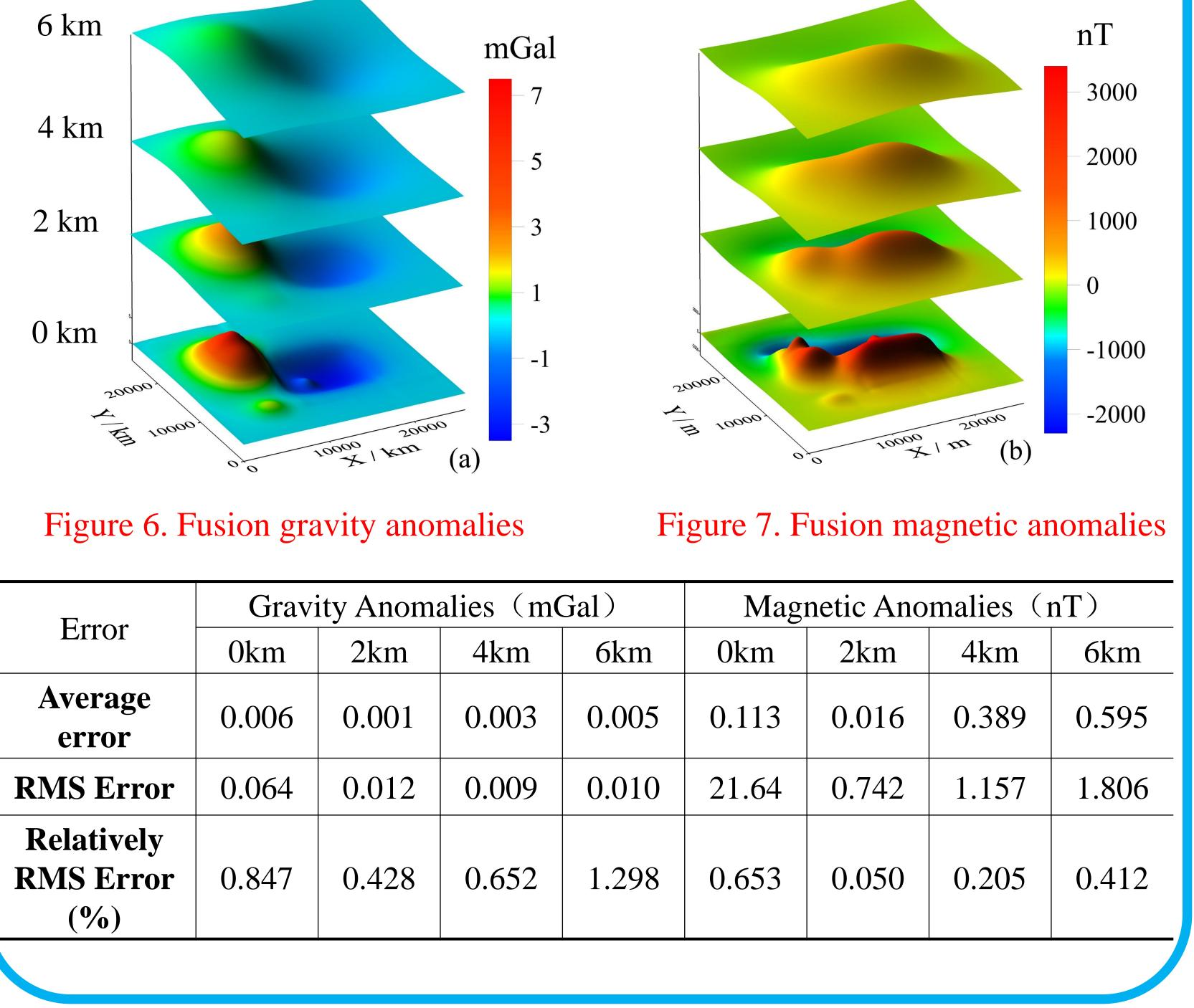



Figure 1. Technical workflow of the fusion scheme

Model Tests

The theoretical model is a model that combinates 5 vertical hexahedrons (Figure 2). There are 3 observation surface, and the scale of observation surface 1 and 2 are the same and is two times of observation surface3. These 3 observation surfaces have white and superimposed region on the horizontal direction and are different dimensional(Figure 3). Their forward data of gravity and magnetic anomalies are shown in Figure 4 and Figure 5. Through the fusion workflow that we proposed we get the fusion potential field data on the plane surface of z=0km, -2km, -4km and -6km(Figure 6 and Figure 7), and the error was calculated.

This study is supported by the National Key R&D Program of China (grant no. 2017YFC0602202)

Preliminary Study on Multi-dimensional and Multi-scale Gravity and Magnetic Data Fusion Scheme



Xiaolin Ji¹, Wanyin Wang¹, Fuxiang Liu¹, Min Yang^{1,2}, Shengqing Xiong³, Jie Ma¹ 1 Chang'an University, Institute of Gravity and Magnetic Technology, School of Geology Engineering and Geomatics, Xi'an, Shaanxi, CN 2 Memorial University of Newfoundland, Earth Sciences, St. John's, Canada (miny@mun.ca) 3 China Aero Geophysical Survey & Remote Sensing Center for Natural Resources, Beijing, CN

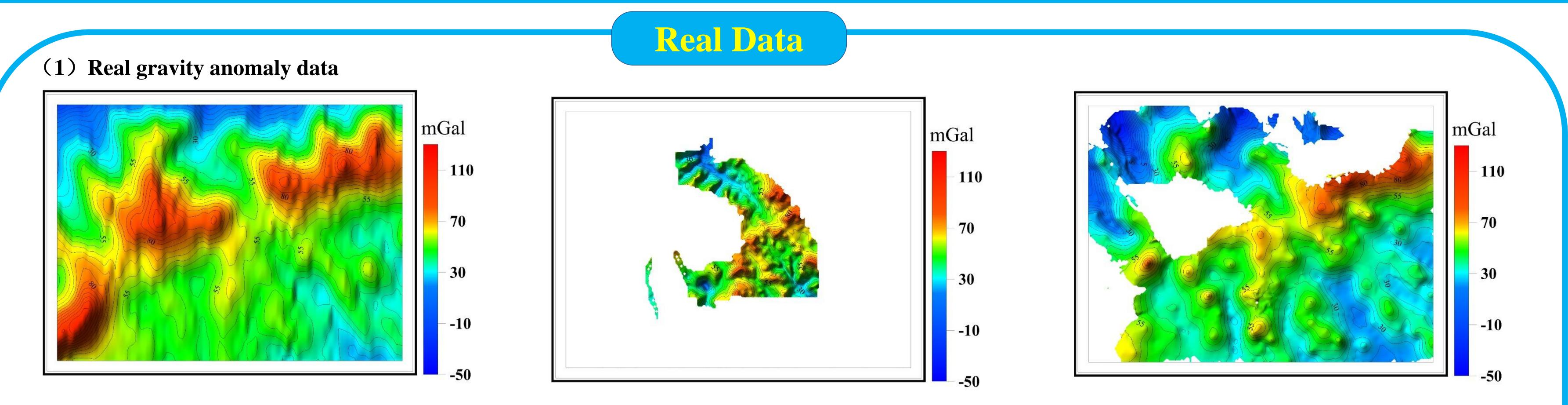
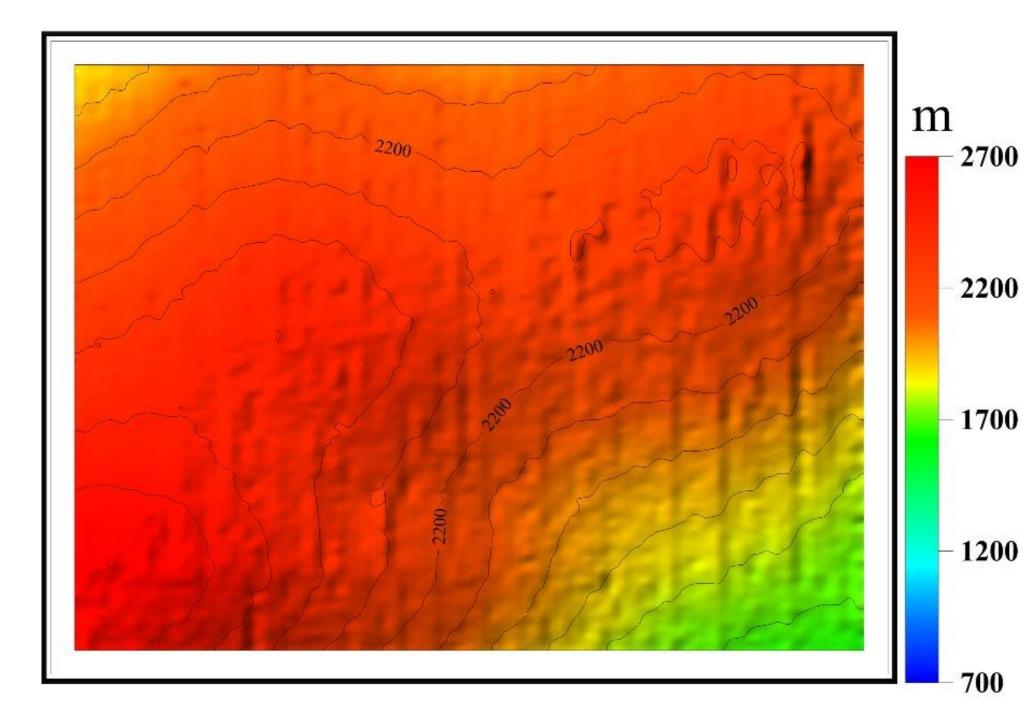


Figure. 8 Aeronautical gravity anomaly(Scale:1:50,000)

Figure. 9 Ground gravity anomaly(Scale:1:50,000)

Figure. 10 Ground gravity anomaly(Scale:1:200,000)



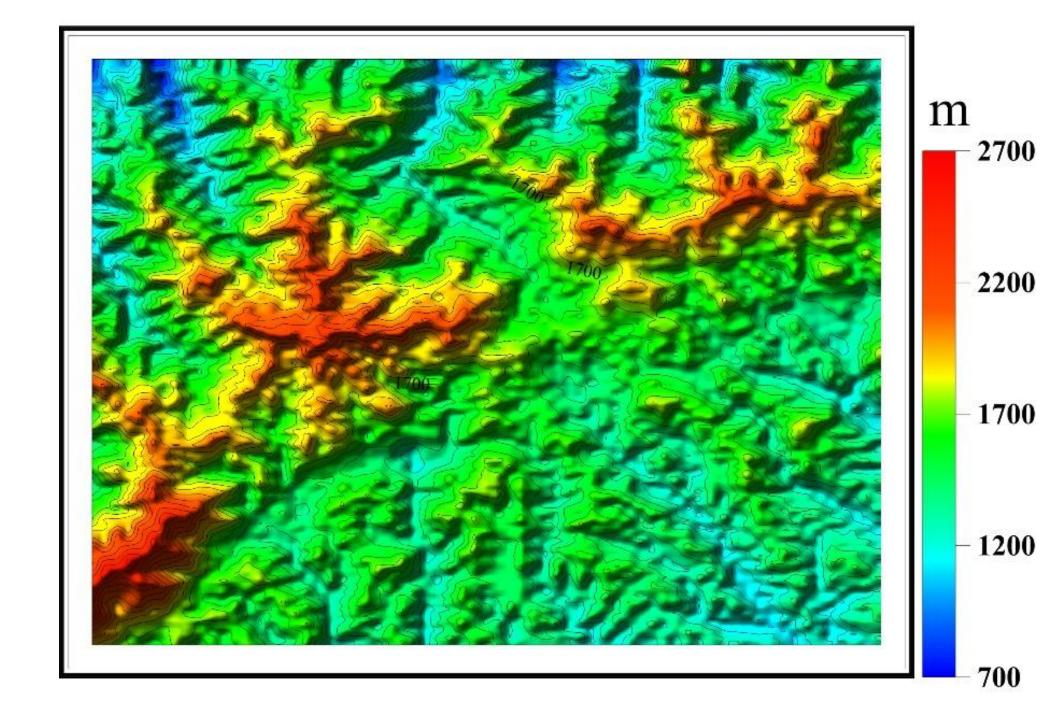


Figure.	12 Observation	n surface (of the	ground	gravity
\mathcal{C}				\mathcal{O}	

Statistical	multi-	multi-	multi-	
Items	dimensional	dimensional	dimensional	
Items	and multi-scale	and multi-scale	and multi-scale	
Correlation	0.0025	0.0000	0.9133	
Coefficient	0.8835	0.8888		
Mean				
Deviation	-0.017	4.91×10 ⁻⁶	2.81×10-5	
(mGal)				
RMS				
Deviation	7.546	7.379	6.556	
(mGal)				
Relatively				
RMS	6060	6012	6.054	
Deviation	6.968	6.813		
$(0/_{0})$				

Figure. 11 Observation surface of the aeronautical gravity

The test of single-dimensional and multi-scale fusion are used the two ground gravity data whose scale are 1:50,0000 and 1:200,000(Figure 13). The test of multidimensional and single-scale fusion are used the aeronautical gravity data whose scale are all 1:50,0000(Figure 14). The test of multi-dimensional and multi-scale fusion are used the two ground gravity data whose scale are 1:50,000 and 1:200,000 and the aeronautical gravity data whose scale is 1:50,0000(Figure 15). The deviation of the observation ground gravity data and the calculated gravity data on the ground from the aeronautical gravity data are statistics.

Single-dimensional and multi-scale fusion test

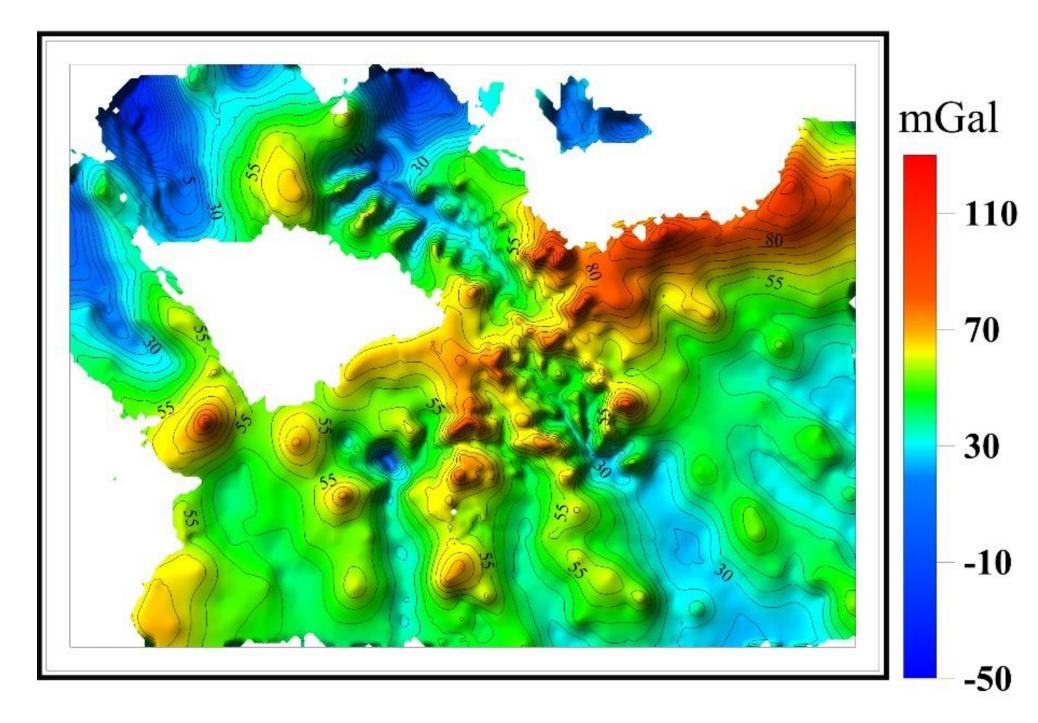
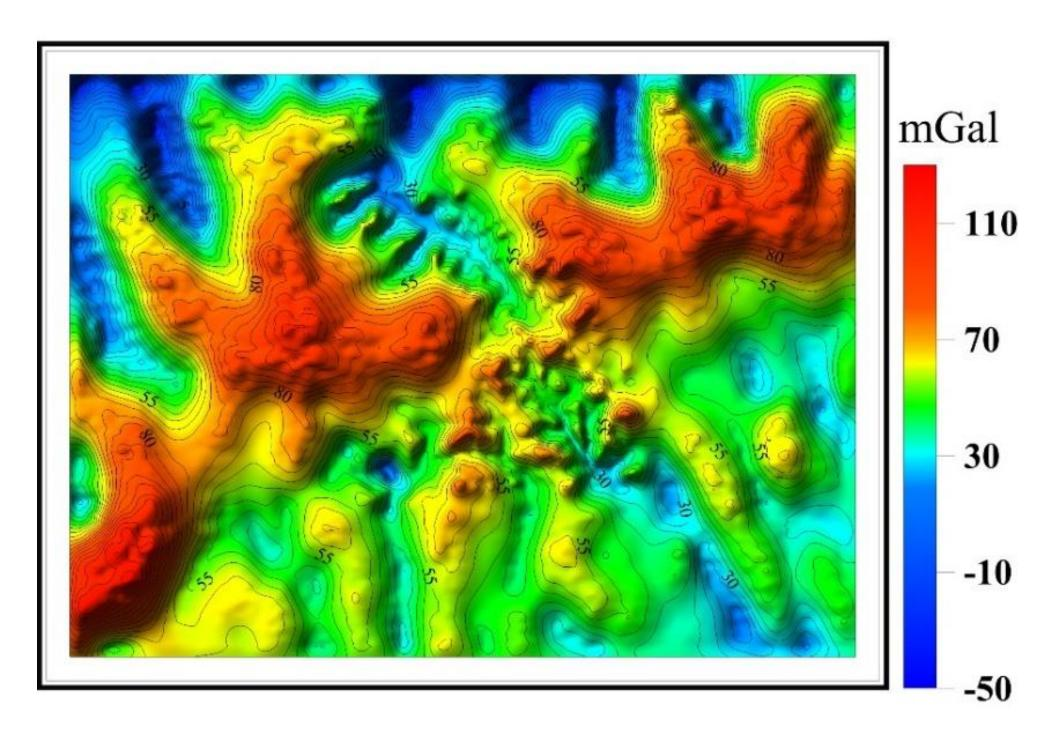


Figure. 13 Fusion gravity using the two ground gravity data whose scale are 1:50,0000 and 1:200,000

Multi-dimensional and single-scale (3) fusion test





Multi-dimensional and multi-scale fusion test

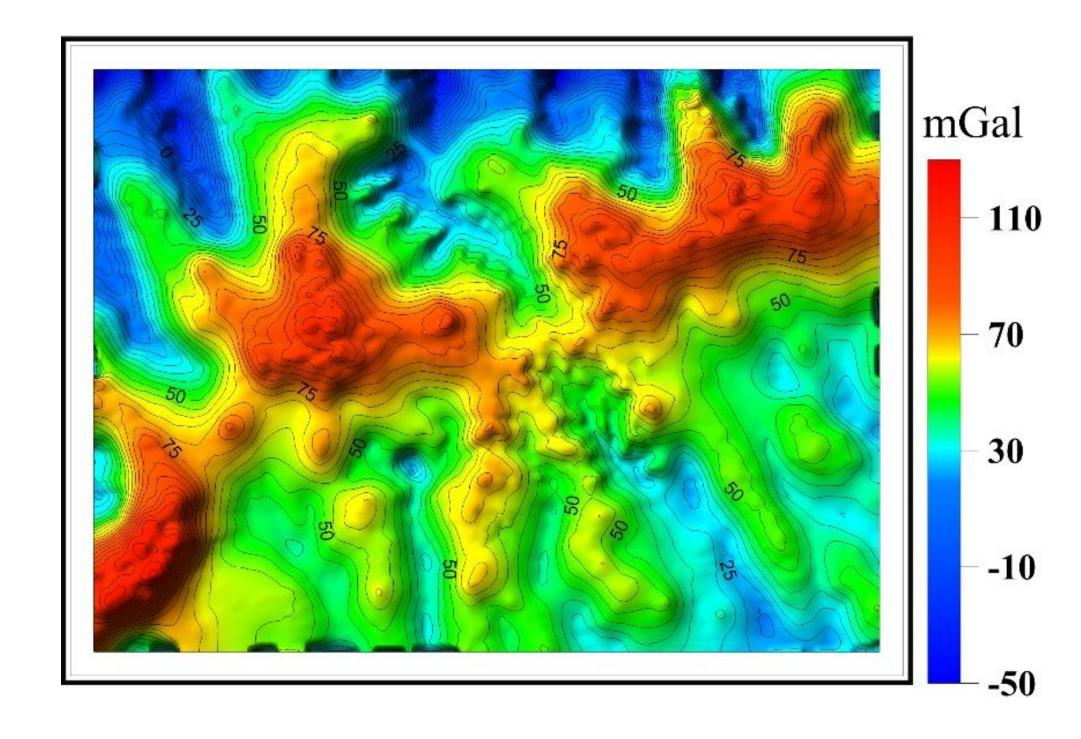


Figure. 15 Fusion gravity using the two ground gravity data whose scale are 1:50,000 and 1:200,000 and the aeronautical gravity data whose scale is 1:50,0000

Figure. 14 Fusion gravity using the aeronautical gravity data and the ground gravity data whose scale are all 1:50,0000

Conclusion

The fusion workflow we proposed in this presentation can be used in the fusion of the multi-dimensional (aeronautical, ground and ocean) and multi-scale gravity and magnetic data. The tests on theoretical models show that this fusion workflow is able to achieve the fusion of the multi-dimensional and multi-scale gravity and magnetic data. It has well fusion results and small error, the fusion data conform to the characteristics of the potential field data and can meet the needs of later processing and transformation for data. The fusion workflow is used to achieve the fusion of measured aeronautical gravity data and ground gravity data at different scales in a certain place of China. The fusion workflow we proposed has good practical significance and promotion value.

[1] Shizhe Xu. The integral-iteration method for continuation of potential field. *Chinese J.Geophysics*, 2006, 49(4):1176-1182. Wangyin Wang, Zhiyun Qiu, et al. The research to the extending edge and [2] interpolation based on the minimum curvature method in potential field data processing. Progress in Geophysics.(in Chinese), 2009, 24(4):1327-1338. [3]Fen Liu, Wanyin Wang, Xiaolin Ji. Influence factors and stability analysis of plane potential field continuation in space and frequency domains. *Geophysical* and Geochemical Exploration, 2019, 43(02):320-328.

References

This study is supported by the National Key R&D Program of China (grant no. 2017YFC0602202)