



# 3D basin and petroleum system modelling in the North Sea Central Graben - a Dutch, German, Danish cross-border study

Rüdiger Lutz, Jashar Arfai, Susanne Nelskamp, Anders Mathiesen, Niels Hemmingsen Schovsbo, Stefan Ladage, Peter Britze, and Margaret Stewart.

Federal Institute for Geosciences and Natural Resources (BGR), Hannover, Germany (r.lutz@bgr.de)

<sub>2</sub>Geological Survey of the Netherlands (TNO), Princetonlaan 6, 3584CB Utrecht, Netherlands

₃Geological Survey of Denmark and Greenland (GEUS), Øster Voldgade 10, DK-1350 Copenhagen, Denmark

<sup>4</sup>British Geological Survey (BGS), The Lyell Centre, Edinburgh EH14 4AP, UK





This project has received funding from the European Union's Horizon 2020 research and innovation programme under grant agreement No 731166









Geological
Analysis and
Resource
Assessment of selected
Hydrocarbon systems

























# **GARAH** main objectives

### **Main GARAH objectives**

- Cross border merging and harmonization of geological and geophysical data and interpretation
- Evaluation of the North Sea petroleum systems

### **GARAH - 3D- Pilot study - North Sea Central Graben**

- First cross-country 3D basin and petroleum system model Denmark – Netherlands - Germany
- Incorporating results of recent seismic mapping campaigns carried out by the Dutch (TNO), Danish (GEUS) and German (BGR) geological surveys
- In-place resource assessment of selected petroleum systems

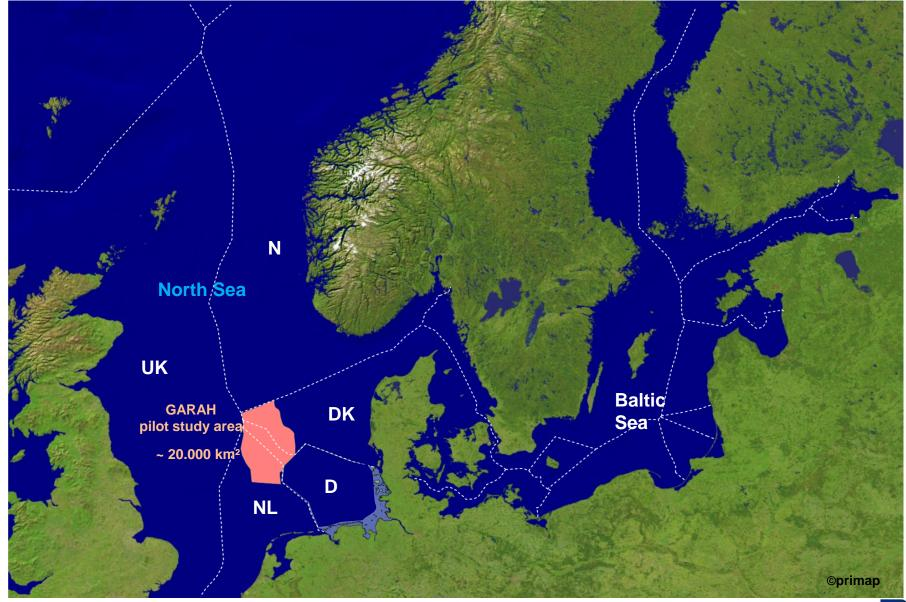

















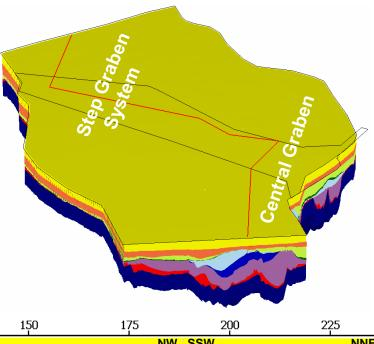


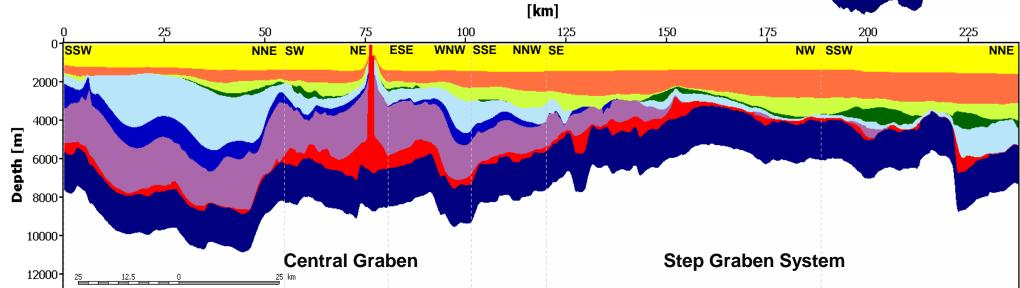






3D model of study area and cross-section















## **GARAH 3D model**

## **Cross-border model**

- Erosion estimates and harmonization of erosion events
- Source rock distribution and properties
- Petroleum system elements and plays
- Lithologies
- Calibration model
- Thermal history

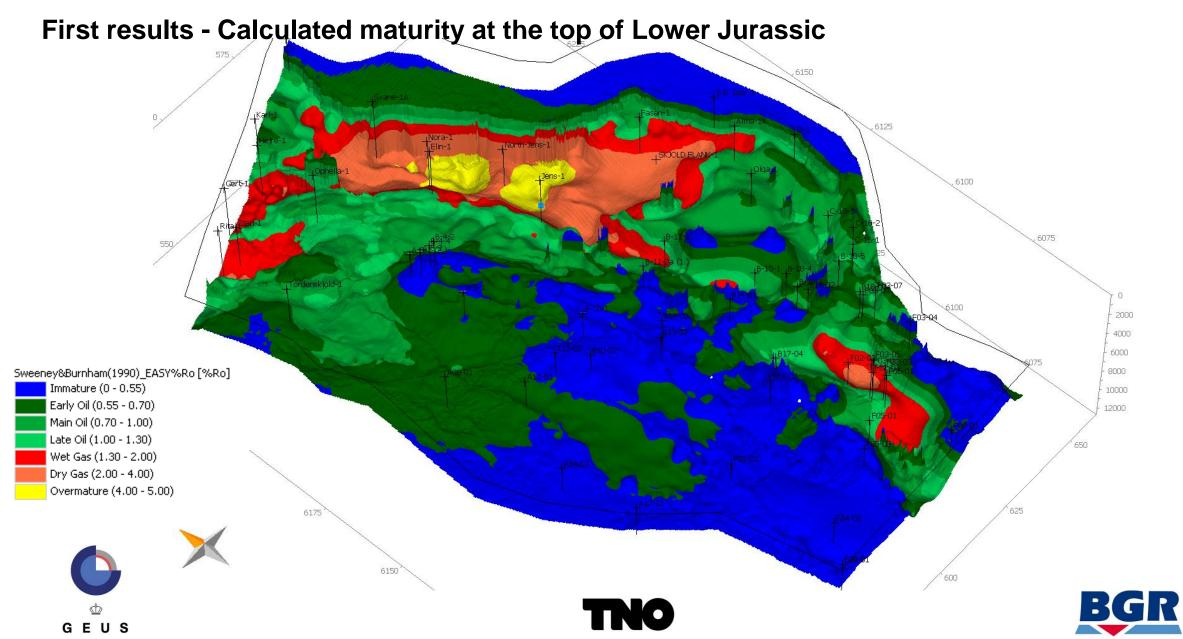
















## Expected results and outlook

### **Main results**

- Conventional and unconventional hydrocarbon generation and accumulation assessment for most important source rock intervals
- Comparison with previous assessments and results from within the project

## **Upcoming work**

- Heat flow modelling of the study area
- Collection and comparison of unconventional resource assessments
- Definition of the main reservoir intervals
- Migration and accumulation modelling for the conventional assessment





