

UNIVERSITA

EGU General Assembly 2020



Interannual stratification changes affect tides in the Gulf of Maine

Daniel Kotzian¹ (dkotzian@uni-bonn.de)

Michael Schindelegger¹, Mattias

Green², Sophie Stolzenberger¹



¹ Institute of Geodesy and Geoinformation, University of Bonn, Germany

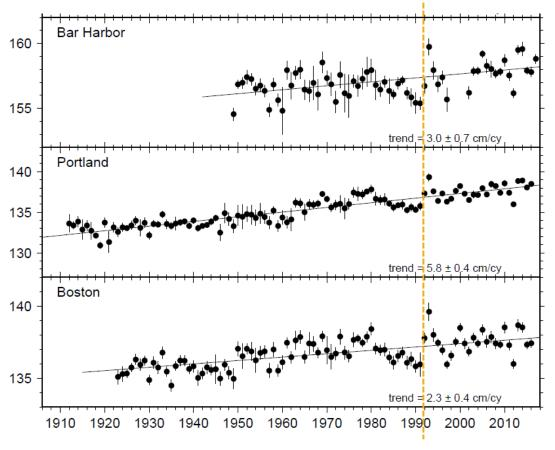


² School of Ocean Sciences, Bangor University, UK

Background



Tides in the Gulf of Maine are changing ...



M₂ amplitude (cm), Ray and Talke (2019)

- Large secular trends
- Interannual variability also $\sim 1 4 cm$
- Causes are unknown

Research Question:

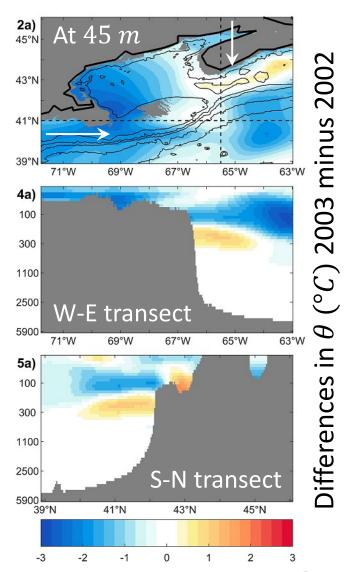
Can M₂ variability from 1990s onward be linked to changes in the regional density structure?

Modeling approach



Regional MITgcm setup:

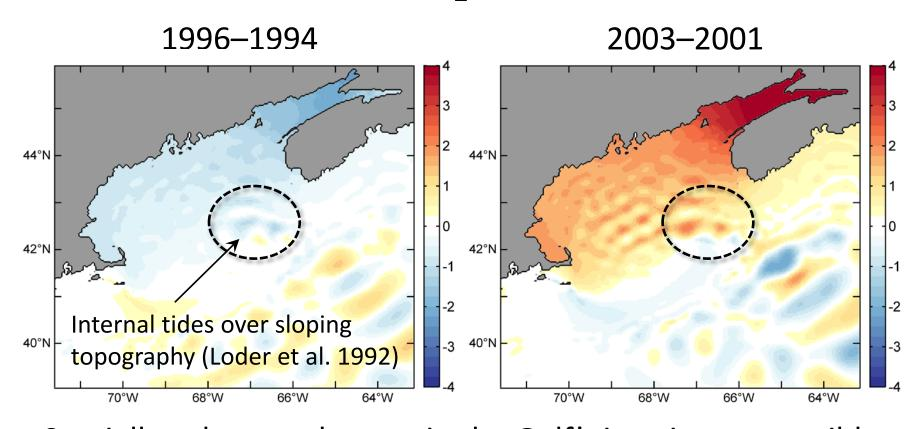
- $1/30^{\circ}$ lat-lon grid, z-coordinate
- 50 vertical layers, shallowest $10\ m$
- One 20-day simulation per year (1992, 1993, ..., 2012, 2013)
- No atmospheric forcing, tidal velocities at open boundaries are the same for each run
- But background hydrography is exchanged on a year-to-year basis:
 - Annual (θ, S) fields from ECCOv5



Results



Simulated changes in M₂ amplitude (cm):



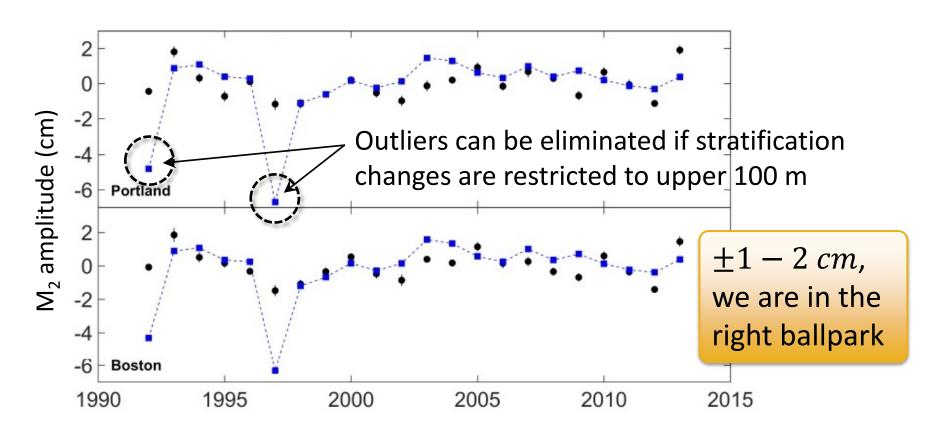
Spatially coherent changes in the Gulf's interior \rightarrow possibly driven by stratification changes at **Northern Georges Bank**

Results



Comparison with tide gauge data (selection):

Observed vs. modeled annual M₂ amplitude changes



Tidal variability Gulf of Maine @



Main take-away message:

The Gulf of Maine tide is sensitive to stratification changes at Georges Bank on interannual time scales

- Assessment of MITgcm simulations:
 - The sign of the modeled M₂ changes is often correct, but there are differences in terms of the magnitude
 - @Boston over 1993–2013: correlation is 0.5, explained var. 20%
 - Model improvement is needed (mixing scheme, vertical layers, ...)
- Is sea-level rise (SLR) another suspect?
 - No ... SLR $\sim 1~m$ is required to get M_2 changes of similar size