









Contributions of fault gouge mineralogy on aseismic creep of active faults: the East Anatolian Fault (Eastern Turkey) as a case study

Müge Yazıcı¹ (yazicimug@itu.edu.tr), Mehran Basmenji¹, Mehmet Köküm², Ugur Dogan³, Cengiz Zabcı¹, Semih Ergintav⁴

¹İstanbul Teknik Üniversitesi, Jeoloji Müh. Bölümü, Turkey

²Fırat Üniversitesi, Jeoloji Müh. Bölümü, Turkey

³Yıldız Teknik Üniversitesi, Harita Müh. Bölümü, Turkey

⁴Boğaziçi Üniversitesi, Kandilli Rasathanesi ve Deprem Araştırma Enstitüsü, Jeodezi Bölümü, Turkey

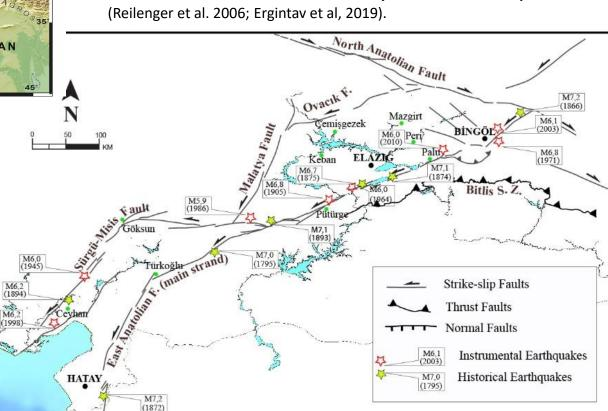
*We would like to thanks to ITU geochemical team and Dr. Hatice Ünal Ercan for analyzing of the XRD data

The East Anatolian Fault



Simplified tectonic map of the Eastern Mediterranean

The lack of seismicity and surface rupturing earthquakes rise a question; Is there a seismic gap or an aseismic motion at the ~80 km length Palu Segment



The East Anatolian Fault is the boundary

between the Arabian plate and the Anatolian

Block, which has 10 mm/yr sinistral slip rate

The historical and instrumental seismicity along the EAF. Historical earthquakes modified from Duman and Emre (2013) (Ambraseys, 1989; Ambraseys and Finkel, 1995; Ambraseys and Jackson, 1998; Tan et al., 2008; Palutoğlu and Şaşmaz, 2017). Instrumental seismicity (http://www.koeri.boun.edu.tr/sismo/zeqdb). From: Köküm, M., Özçelik, F. 2020.

The Palu segment

Alluvium

Holocene

Quaternary

Palu Formation

Kırkgeçit Formation M. Eocene-Oligocene

Maden Complex M. Eocene

Hazar Group U. Maas-L. Eocene

Elazığ Mag.

Stream

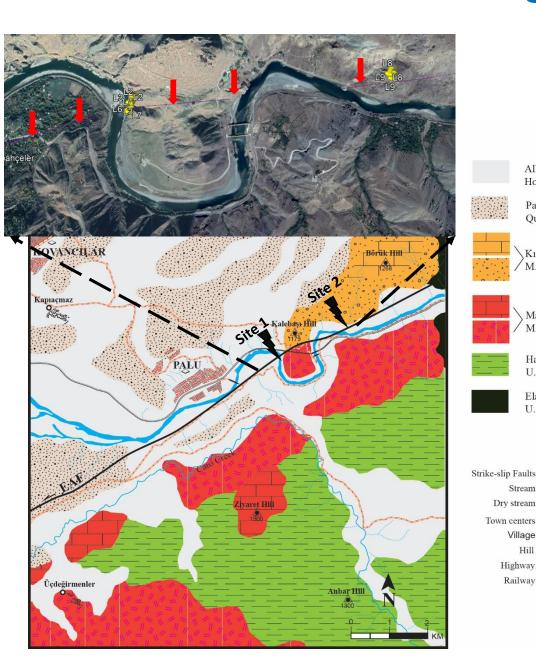
Village Hill

Highway Railway

Dry stream

U. Cretaceous

.....



Recent geodetic measurements show significant aseismic creep.

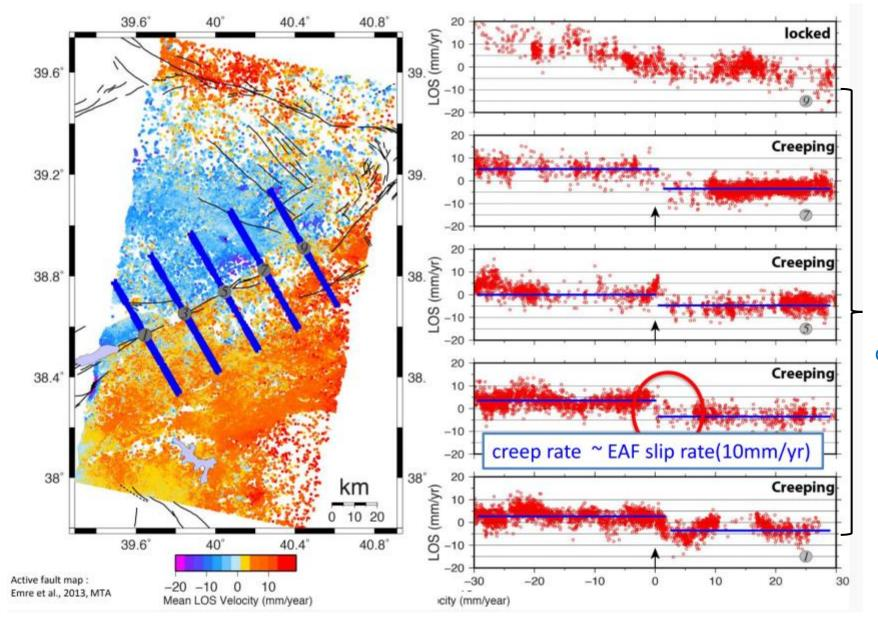
QUESTION

Can we understand the mechanical signature of the creep from the petrography of the fault zone.

THE WAY

We took 22 fault rock samples from 2 sites where the creep signals are continuously recorded in between by a creepmeter (~38,6975° / 39.9503°).

Geodetic observations for more information see (Ergintav et al. 2018, EGU)



Fault rocks along the Palu segment







Samples were collected by using 20cm length 4 cm wide steel pipe from the clay rich fault gouge of the Palu segment.

Sampling



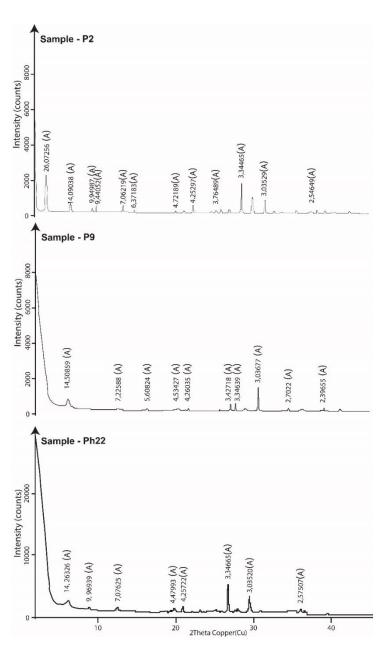
Collected fault gouge samples were handcrushed to powder for bulk-rock X-ray Powder Diffraction (XRD) analysis.

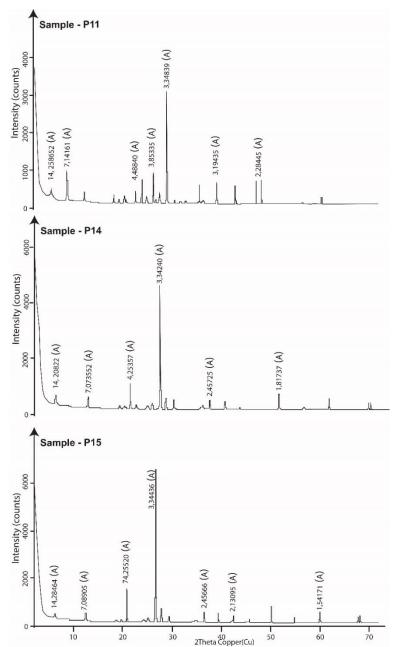
We followed the method of the Moore and Reynolds (1997) for the XRD analyses.

Moreover, we follow the methodology of similar studies along the San Andreas Fault and the North Anatolian Fault (Kaduri et al., 2017; Moore and Rymer, 2012; Schleicher et al., 2012; French et al., 2014).

Location No	Sample No
L1	P1, P2
L2	P3, P4, P5
L3	P6, P7, P8, P9
L4	P10, P11, P12
L5	P13
L6	P14
L7	P15
L8	Ph16, Ph17, Ph18, Ph 19
L9	Ph20, Ph21, Ph22

The XRD-spacing





Preliminary Interpretations

The bulk-rock XRD results reflect the presence of smectite as the main clay mineral in addition to albite, chlorite-kaolinite and illite-mica minerals within the fault rocks, where aseismic creep was measured by creepmeter.

This preliminary result suggests a linkage between the creeping and petrophysical properties of fault rocks, where existence of smectite minerals can effect the frictional properties of the fault.

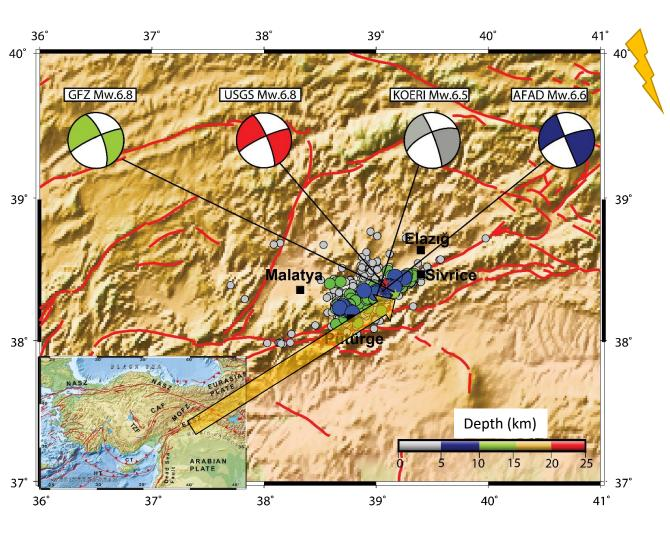
Future Work

Our lab work is interrupted by the COVID-19 outbreak, however, clay fraction will be done to examine the properties of clay minerals hopefully after relaxation.

Electron microscope (SEM) analyses will be done to see the microstructure of the fault gouge and will correlate with the creeping.

The number of samples can be increased.

BONUS: The importance of 'ephemeral' structures in ultraprecise mapping of the earthquake fault (24 January 2020 Mw 6.8 Sivrice Earthquake)



Mw 6.8 earthquake happened at the Pötürge segment (next to Palu segment) on the EAF.

Field Observations just after the earthquake



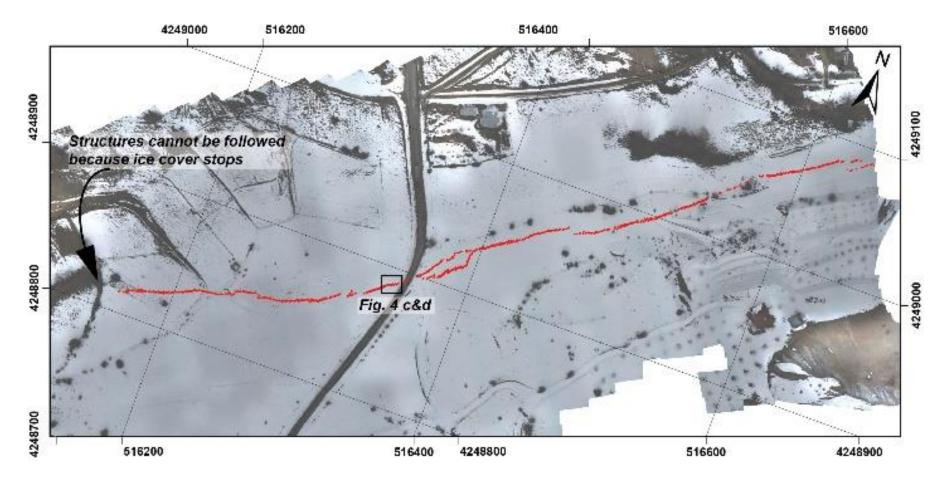
The orientation and opening of tension gashes perfectly fit to a sinistral shear zone!

There we observed many surface cracks along the earthquake segment, however none of them show a clear evidence for kinematic analyses, except ones in the ice cover.



There are small offsets along these tension gashes, where possibly we can measure the coseismic deformation.

The measured cumulative 15 cm slip also corresponds the co-seismic deformation measured by the GPS (More info at D1261 | EGU2020-11072).



This study is under review and hopefully will be published (Zabci et al. 2020???)

References

- Ambraseys, N. N. 1989. Temporary seismic quiescence: SE Turkey. Geophysical Journal 96, 311–331.
- Ambraseys, N. N., Finkel, C. 1995. The Seismicity of Turkey earthquake of 19 December 1977 and the seismicity of the Adjacent Areas 1500–
 1800. Eren Yayıncılık ve Kitapcılık, İstanbul. 240.
- Ambraseys, N. N., Jackson, J. A. 1998. Faulting associated with historical and recent earthquakes in the Eastern Mediterranean region.
- Duman, T.Y., Emre, Ö. 2013. The East Anatolian Fault: geometry, segmentation and jog characteristics. Geological Society London, Special Publications, 372.
- Ergintav, Semih, et al. "New evidence for spatiotemporal fluctuations of slip rate on the East Anatolian Fault, Turkey from newly installed creepmeters and seismological data." EGU General Assembly Conference Abstracts. Vol. 20. 2018.
- French, M. E., H. Kitajima, J. S. Chester, F. M. Chester, and T. Hirose. "Displacement and dynamic weakening processes in smectite-rich gouge from the Central Deforming Zone of the San Andreas Fault." Journal of Geophysical Research: Solid Earth 119, no. 3 (2014): 1777-1802.
- Kaduri, M., Gratier, J.-P., Lasserre, C., Çakir, Z., and Renard, F., 2019. Quantifying the Partition Between Seismic and Aseismic Deformation Along Creeping and Locked Sections of the North Anatolian Fault, Turkey, Pure and and Applied Geophysics, DOI: 10.1007/s00024-018-2027-2
- Köküm, M., Özçelik, F. 2020. An example study on re-evaluation of historical earthquakes: 1789 Palu (Elazığ) earthquake, Eastern Anatolia, Turkey. Bulletin of the Mineral Research and Exploration. 161, 157-172. https://doi.org/10.19111/bulletinofmre.603929
- Moore D.M. Reynolds R.C.Jr, 1997, X-Ray Diffraction and the Identification and Analysis of Clay Minerals (2nd ed.): New York, Oxford University Press, 378p.
- Moore, Diane E., and Michael J. Rymer. "Correlation of clayey gouge in a surface exposure of serpentinite in the San Andreas Fault with gouge from the San Andreas Fault Observatory at Depth (SAFOD)." Journal of Structural Geology 38 (2012): 51-60.
- Palutoğlu, M., Şaşmaz, A. 2017. 29 November 1795 Kahramanmaraş Earthquake, Southern Turkey. Bulletin of the Mineral Research and Exploration (155):10
- Reilinger, R., McClusky, S., Vernant, P., Lawrence, S., Ergintav, S., Çakmak, R., Özener, H., Kadirov, F., Guliev, I., Stepanyan, R., Nadariya, M., Hahubia, G., Mahmoud, S., Sakr, K., ArRajehi, A., Paradissis, D., Al-Aydrus, A., Prilepin, M., Guseva, T., Evren, E., Dmitrotsa, A., Filikov, S.V., Gomez, F., Al-Ghazzi, R., Karam, G. 2006. GPS constraints on continental deformation in the Africa-Arabia-Eurasia continental collision zone and implications for the dynamics of plate interactions. J. Geophys. Res. 111, B05411.
- Schleicher, A. M., Van Der Pluijm, B. A., & Warr, L. N. (2012). Chlorite-smectite clay minerals and fault behavior: New evidence from the San Andreas Fault Observatory at Depth (SAFOD) core. Lithosphere, 4(3), 209-220.
- Tan, O., Tapırdamaz, M. C., Yörük, A. 2008. The earthquake catalogues for Turkey. Turkish Journal of Earth Sciences 17, 405–418.

Acknowledgements

This research is supported by the Project Number 118Y435 of The Scientific and Technological Research Council of Turkey (TUBITAK)