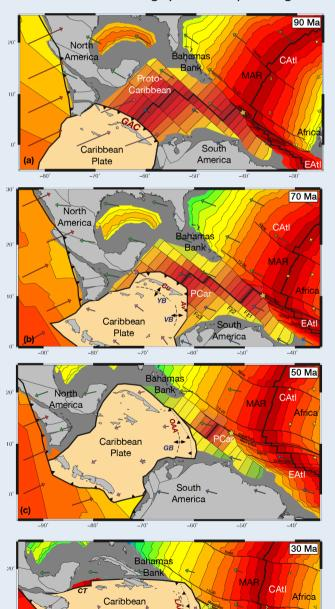
Evolution of Caribbean subduction from P-wave tomography and plate reconstruction

Rob Allen¹, Benedikt Braszus², Saskia Goes¹, Andreas Rietbrock², Jenny Collier¹ and VoiLA team (*Nick Harmon³*, *Tim Henstock*³, *Stephen Hicks*^{1,3}, *Kate Rychert*³, *Ben* Maunder¹, Jeroen van Hunen⁵, Lidong Bie², Jon Blundy⁴, George Cooper^{4,5}, Richard Davy¹, Mike Kendall⁴, Colin Macpherson⁵, Jamie Wilkinson^{1,6}, and Marjorie Wilson⁷)



Plate reconstruction

Reconstruction: Müller et al. (Tectonics, 2019) updated as follows: (1) improved geometry of Atlantic opening boundaries (2) Proto-Caribbean opening was reconstructed using an improved geometry of the ridge between North and South America and assuming symmetric spreading



Velocity 20 mm yr

90 Ma - early stage of subduction along Great Arc of the Caribbean (GAC), while Proto-Caribbean ridge was actively spreading => forming two slabs

70 Ma – northern and southern parts of the GAC migrate outwards to subduct the oldest Proto-Caribbean lithosphere, accompanied by back-arc spreading in the Yucatán (YB) and Venezualan (VB) Basins. Proto-Caribbean ridge stops spreading. Fz1, Fz2, Fz3 are hypothetical fracture zones

50 Ma – northern (Cuban) segment of GAC inactive after docking against the Bahamas Bank, and back-arc spreading initiated in the Grenada Basin (GB), allowing the active arc to move eastwards to the Outer Antillean Arc (OAA).

30 Ma - subduction of the largeoffset fracture zone at the eastern end of the Proto-Caribbean (marked as Fz1 on 70 Ma map has led to a rapid younging of the subducting slab, inducing a forward jump of the active arc to the current Lesser Antillean Arc (LAA)

Fig. 2

Age (x 10⁹ years)

Background

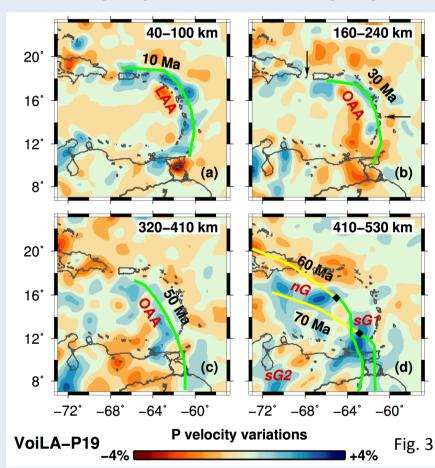
- Caribbean subduction governed tectonic evolution, associated hazards and distribution natural resources. One of only two zones that subducts Atlantic seafloor, formed by slow-spreading, a global end member
- of old oceanic lithosphere subducting at slow speeds. • Poorly understood subduction history involving changes in length and shape of the trench and several generations of arcs.

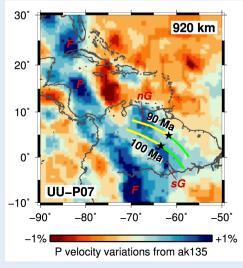
Aims

- In our Volatile Recycling in the Lesser Antilles (VoiLA) project, we installed the first ocean-bottom seismometer (OBS) network in the region (red triangles, Fig. 1). Using these data, we improve imaging of the eastern Caribbean upper mantle using teleseismic P waves,
- We compare imaged fragments of subducted plate with subduction locations predicted from a recently published plate reconstruction.

P-wave tomography

model VoiLA-P19: Joint inversion of data from regional seismic networks (VoiLA experiment and additional land stations on Fig .1) together with the highest quality data from the global EHB catalogue [Engdahl et al., BSSA 1998], using the method of Widiyantori and van der Hilst (GJI 1997) where a fine regional grid is embedded in a coarser global grid.





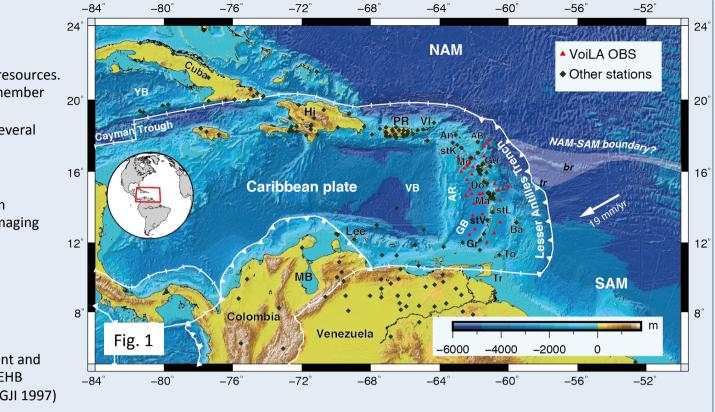
Upper mantle: Good match between observed high velocity anomalies and reconstructed trenches with slab sinking rate of ~1 cm/yr, consistent with convergence rates along the Caribbean subduction zones. Above ~ 200 km depth, high velocities correspond to position of subduction along Lesser Antilles Arc

- (LAA),
- Antilles Arc (OAA),
- in the transition zone to the part of the Great Arc of the a weakness zone, where we slab segments
- American continental keel

In the lower mantle, our predicted slab positions agree well with two anomalies below north-eastern South America, as imaged by Van Benthem et al. (JGR, 2013). Slabs subducted at the northern and southern GAC were separated by the at this time active proto-Caribbean ridge (*)

⁻ig. 4

Acknowledgments: Funded by NERC consortium grant (NE/K010824/1). Thanks to all who sailed on cruises RRS James Cook JC133 and JC149, our partners at the University of West Indies Seismic Research Centre (SRC), the German Instrument Pool for Amphibian Seismology (DEPAS), and UCSD (Scripps) for ¹Imperial College London, ²Karlsruhe Institute of Technology, ³University of Southampton, providing ocean-bottom seismometers. ⁴University of Bristol, ⁵Durham University, ⁶Natural History Museum London, ⁷University of Leeds



between ~250-450 km correspond to subduction along the Outer

southern (sG) and northern (nG) Caribbean. \blacklozenge – position of extinct Proto-Caribbean spreading centre, propose the GAC slab tore into two

• **sG2** may be a segment of the sG slab sheared off against South

Conclusions

- In eastern Caribbean upper mantle, material subducted at different trenches from 70 Ma has accumulated in similar location due to westward movement of the Americas.
- 100-120 Ma slab in the shallow lower mantle below northeastern South America consistent with start of GAC subduction prior to the most significant phase of **CLIP** plume volcanism
- Slab gaps found at the location of the Proto-Caribbean spreading ridge, detachment of the northern GAC slab after Cuba docked with North America, and a lateral tear below Grenada, likely along a Proto-Caribbean fracture zone.
- NAM-SAM plate boundary is yet to start subducting, but subdued anomalies (arrows Fig 3b) may correspond to hydrated plate-domain boundary between lithosphere formed in Proto-Caribbean and that formed in Equatorial Atlantic .

