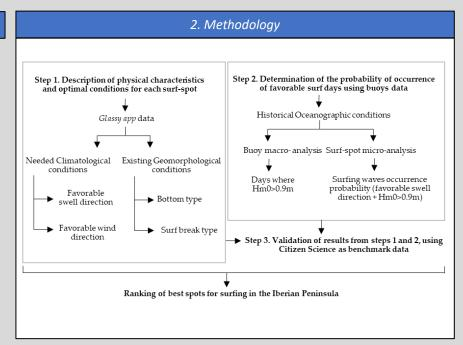
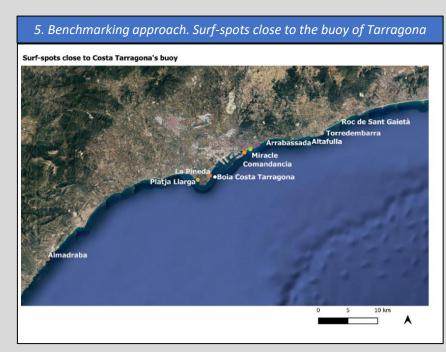
HOW CLIMATE SERVICES CAN PROVIDE THE KNOWLEDGE OF THE EXPECTED SURFING DAYS ON SURF SPOTS IN THE IBERIAN PENINSULA

Boqué Ciurana, A.; Aguilar, E.

Centre for Climate Change C3. Department of Geography. Universitat Rovira i Virgili

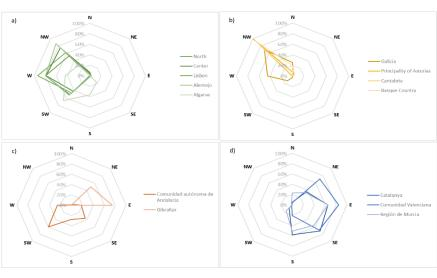
1. Data








3. Favorable swell direction in the Iberian Peninsula's surf-spots. a) Western shore b) Northern shore c) Southern shore d) South-eastern shore







4. Surfing waves occurrence probability and expected surfing days per year when swell is favorable. a) Western shore b) Northern shore c)
Southern shore d) South-eastern shore



