

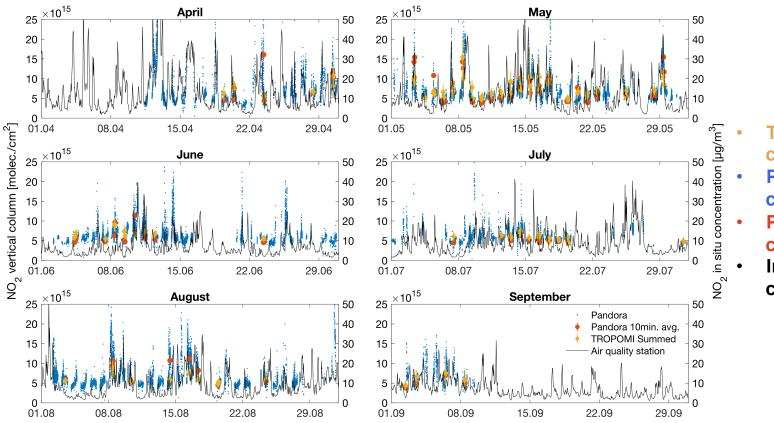
FINNISH METEOROLOGICAL INSTITUTE WEATHER · SEA · CLIMATE · SPACE

Comparison of TROPOMI/Sentinel-5 Precursor NO2 product with ground-based observations in Helsinki and first societal applications

Iolanda lalongo, Henrik Virta, Henk Eskes, Jari Hovila, and John Douros

Datasets

Location: Kumpula, Helsinki Time period: April-September 2018 Colocation criteria: Time: ±10 min, Overlaying pixel Data screening: TROPOMI QA>0.75, Pandora QF=0,1,10,11



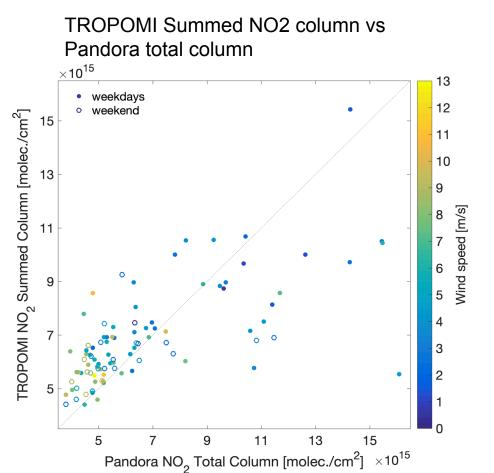
- TROPOMI summed columns
- Pandora total columns
- Pandora total columns (ovp)
- In situ NO2 concentrations

 (\mathbf{i})

BY

CC

Scatterplot comparison



MEAN BIAS = 9.9% (1.2x10¹⁴ molec/cm²) r=0.68 slope=0.42

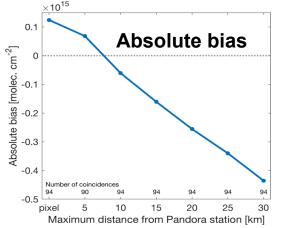
- TROPOMI NO2 is smaller the GB for high NO2 due to dilution within the pixel and higher for low NO2 (stratospheric overestimation?)
- NO2 levels smaller in the weekend due to reduced emission from commuter traffic

Ē

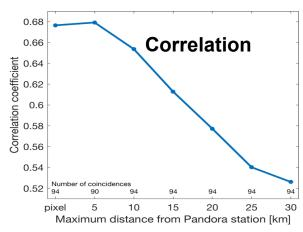
 NO2 levels smaller for strong wind conditions due to transport/dilution

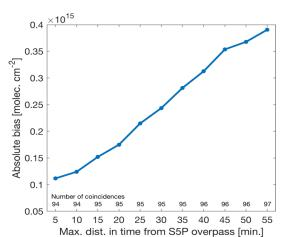


Effect of the overpass criteria

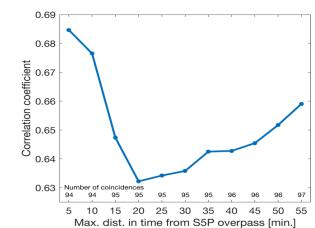


- MD gradually shifts towards negative values when the radius increases
- averaging over a larger area causes the resulting TROPOMI vertical columns (used in the comparison) to become smaller than those obtained from the single overlaying pixel because of the inhomogeneous spatial distribution of NO2
- Correlation decreases at the same time

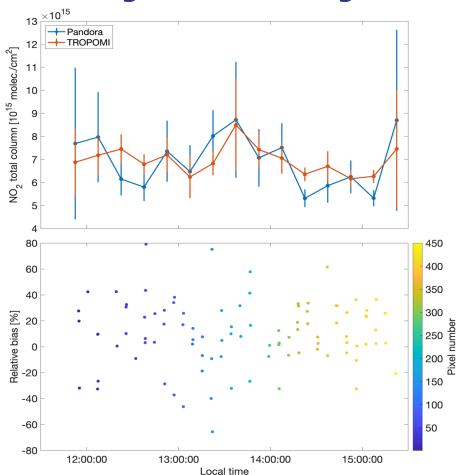


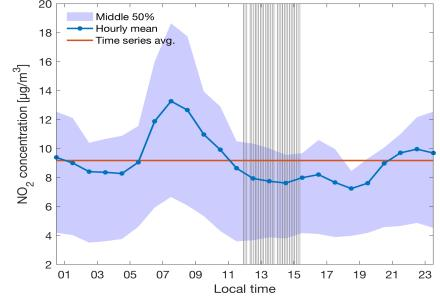


- MD increases with increasing temporal averaging interval
- Averaging over an increasing time range generally slightly reduces the Pandora total column values used in the comparison with TROPOMI, making the MD more positive.



Daily variability

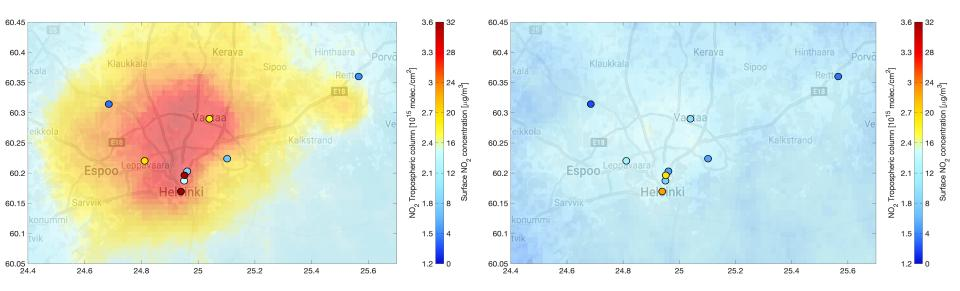




- TROPOMI overpass time is between 12-15 local time. We miss the traffic related morning and afternoon peaks but TROPOMI NO2 value represent about the daily average condition.
- The first ovp of the day corresponds to the left side of the orbit (smaller pixel numbers) while the second to the right side (higher pixels number). The rel. difference is similar but the dispersion in the latter case is somewhat smaller.

BY

Weekly variability



- NO2 levels smaller in the weekend due to reduced emission from commuter traffic
- Both satellite and in situ measurements observe the same weekend effect but quantitatively in situ measurements are more sensitive to changes in pollution occurring at the surface (see next slide)

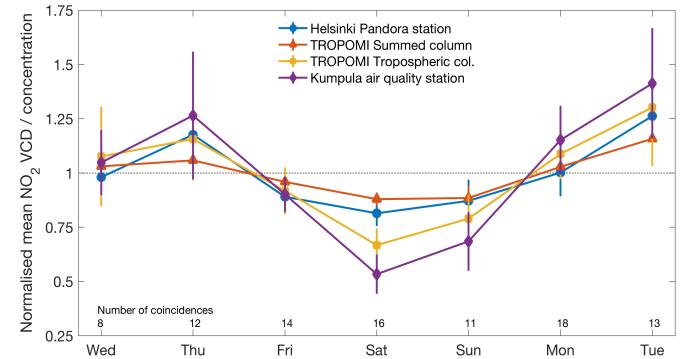






Weekly variability

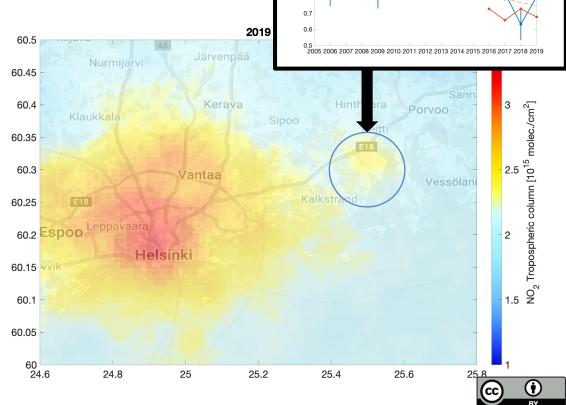
- NO2 surface concentrations show about 30–50 % smaller values during the weekend compared to the weekly average
- TROPOMI tropospheric columns are about 20-30 % lower
- Pandora and TROPOMI summed NO2 vertical are about 10–20 % lower. This is because no weekend effect is expected in the stratospheric fraction of the NO2 column.





Societal applications: NO₂ monitoring over oil refineries to support corporate responsibility

- NO₂ emission from oil refineries in Kilpilahti (Porvoo, 40 km East from Helsinki) detected from satellitebased TROPOMI NO₂ tropospheric columns maps
- OMI NO₂ time series show a similar decrease from satellite- and in situ measurements since 2005 over the refinery
- Information used in company (NESTE) annual sustainability report
- Method: iterative interaction and consulting, service planned on annual basis



1.3

7.1 1.1 1.1 1.1

Ratio to

Societal applications: Report to ministry of Environment

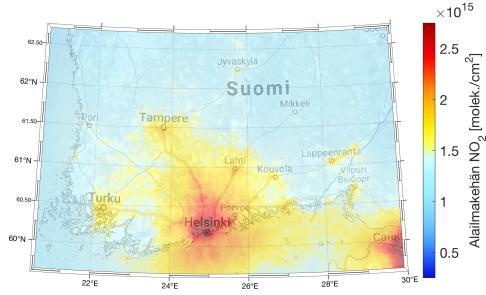
- Aim: evaluate satellite-based NO₂ observations capability to complement traditional in situ surface measurements for air pollution monitoring in Finland
- High resolution NO₂ maps over Finland have been produced from TROPOMI NO2 observations and compared to Pandora and in situ observations (see next slide)
- Results reported to the Finnish Ministry of Environment (FME) to support decision making and will be used in future applications and reporting at national/EU level
- Method: iterative interaction, reporting and consulting, service planned on demand

See more in the display by H. Virta May, 7th at 10:45

D3281 | EGU2020-8301 🖈

Evaluating the Potential of Satellite Measurements in Air Quality Monitoring: A Project for the Finnish Ministry of the Environment

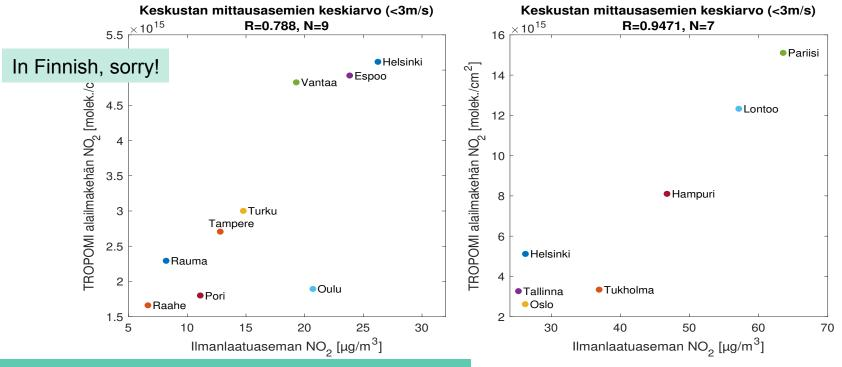
Henrik Virta, Anu-Maija Sundström, Iolanda Ialongo, and Johanna Tamminen



Outcome: Report to FME (in Finnish) available here



Correlation with in situ AQ measurements



See more in the display by H. Virta May, 7th at 10:45

D3281 | EGU2020-8301 🖈

Evaluating the Potential of Satellite Measurements in Air Quality Monitoring: A Project for the Finnish Ministry of the Environment

10

CC

 (\mathbf{i})

BY

Henrik Virta, Anu-Maija Sundström, Iolanda Ialongo, and Johanna Tamminen



.MATIETEEN LAITOS ETEOROLOGISKA INSTITUTET INNISH METEOROLOGICAL INSTITUTE

Thank you

Contact

iolanda.ialongo@fmi.fi @iolandaialongo FUNDING

- ESA DACES Science for society funding
- EU e-shape H2020

REFERENCES

 Ialongo, I., Virta, H., Eskes, H., Hovila, J., and Douros, J.: Comparison of TROPOMI/ Sentinel-5 Precursor NO2 observations with ground-based measurements in Helsinki, Atmos. Meas. Tech., 13, 205–218, https:// doi.org/10.5194/amt-13-205-2020, 2020.

